NEW HIGH SCHOOL FOR LEPPINGTON AND DENHAM COURT





128-134 RICKARD RD, LEPPINGTON NSW 2179

COVER PAGE & DRAWING LIST

LHS-DJRD-00-00-DR-A-REF-A-0000

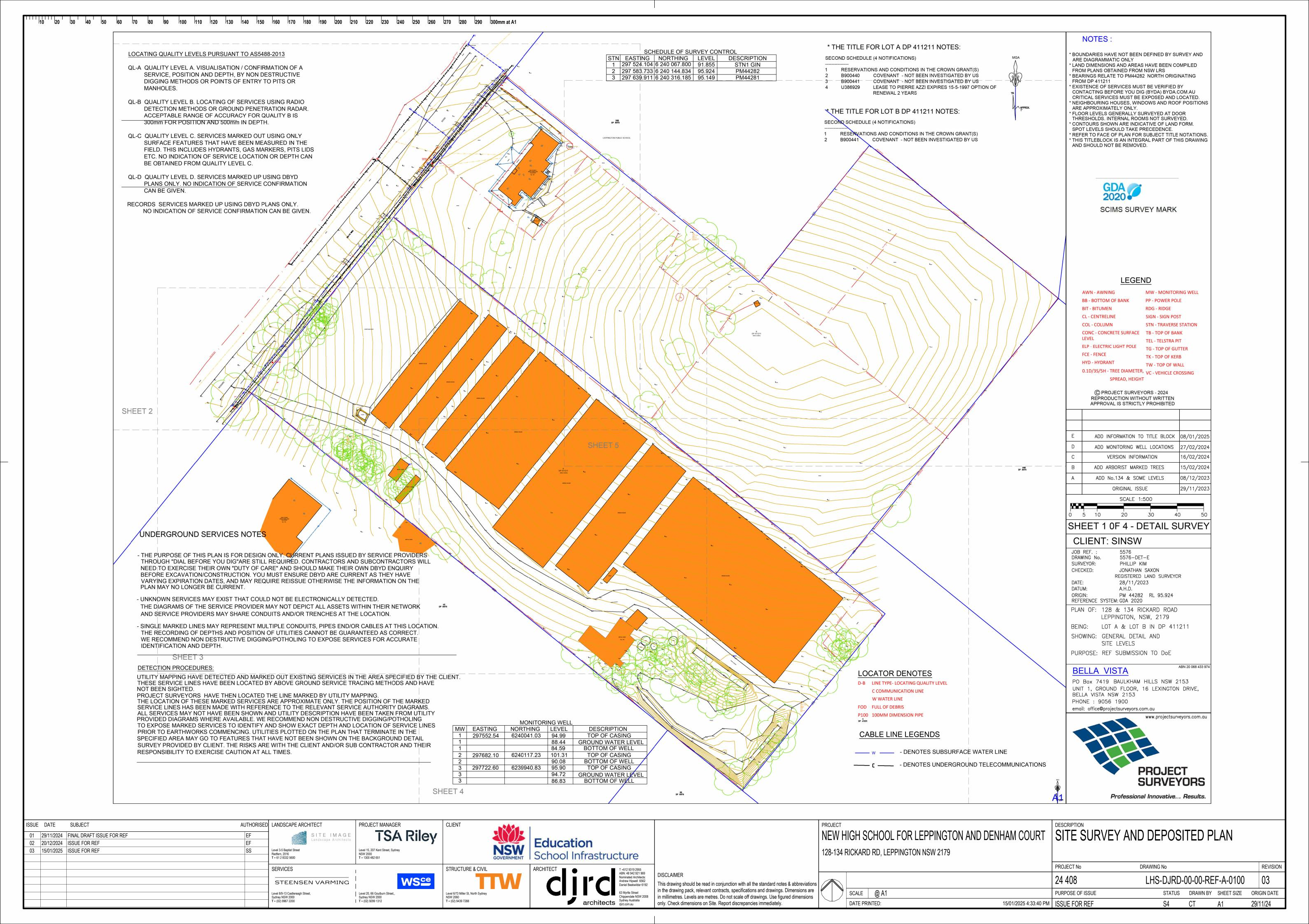
ISSUE FOR REF

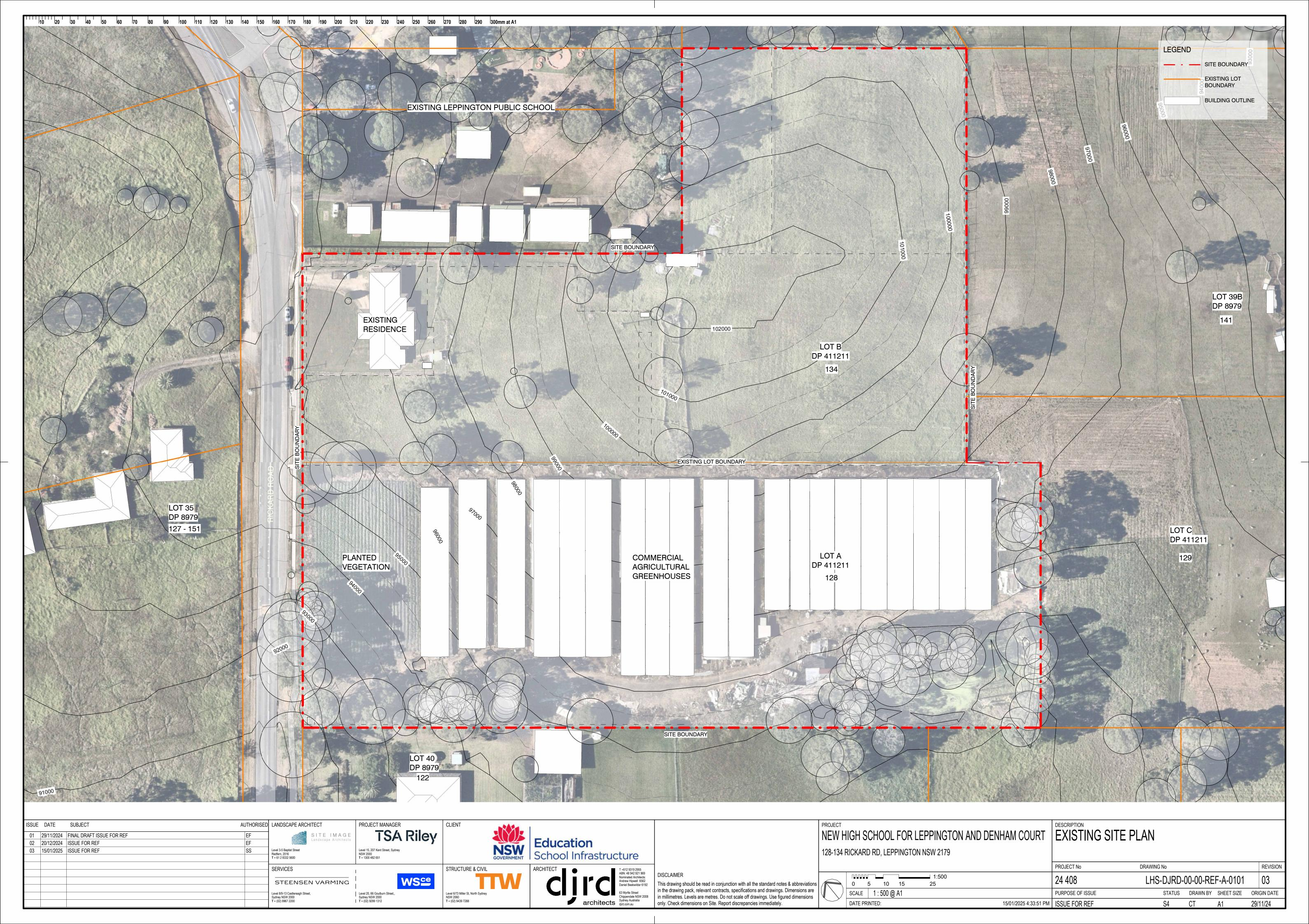
PLANNING DOCUMENTATION

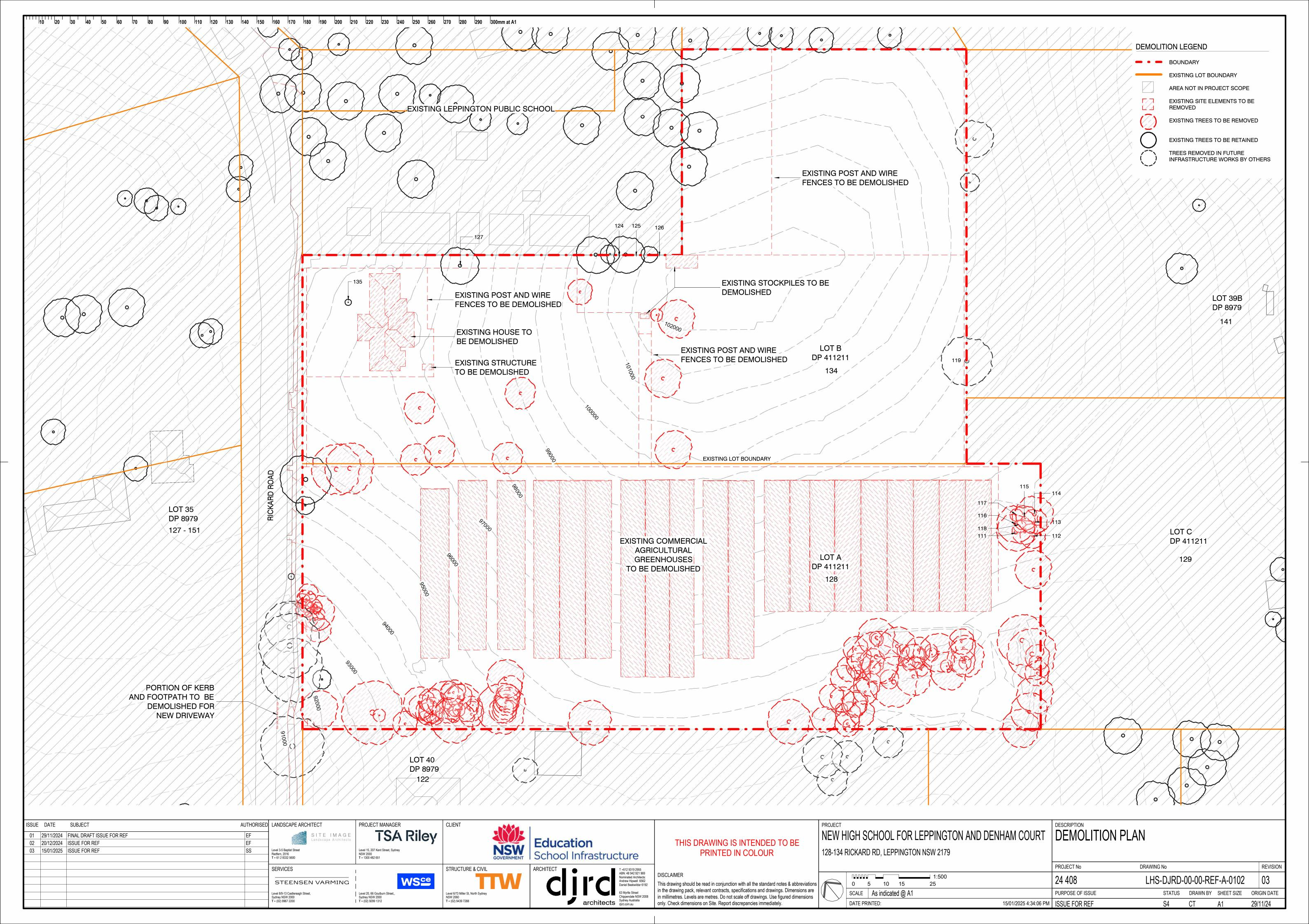


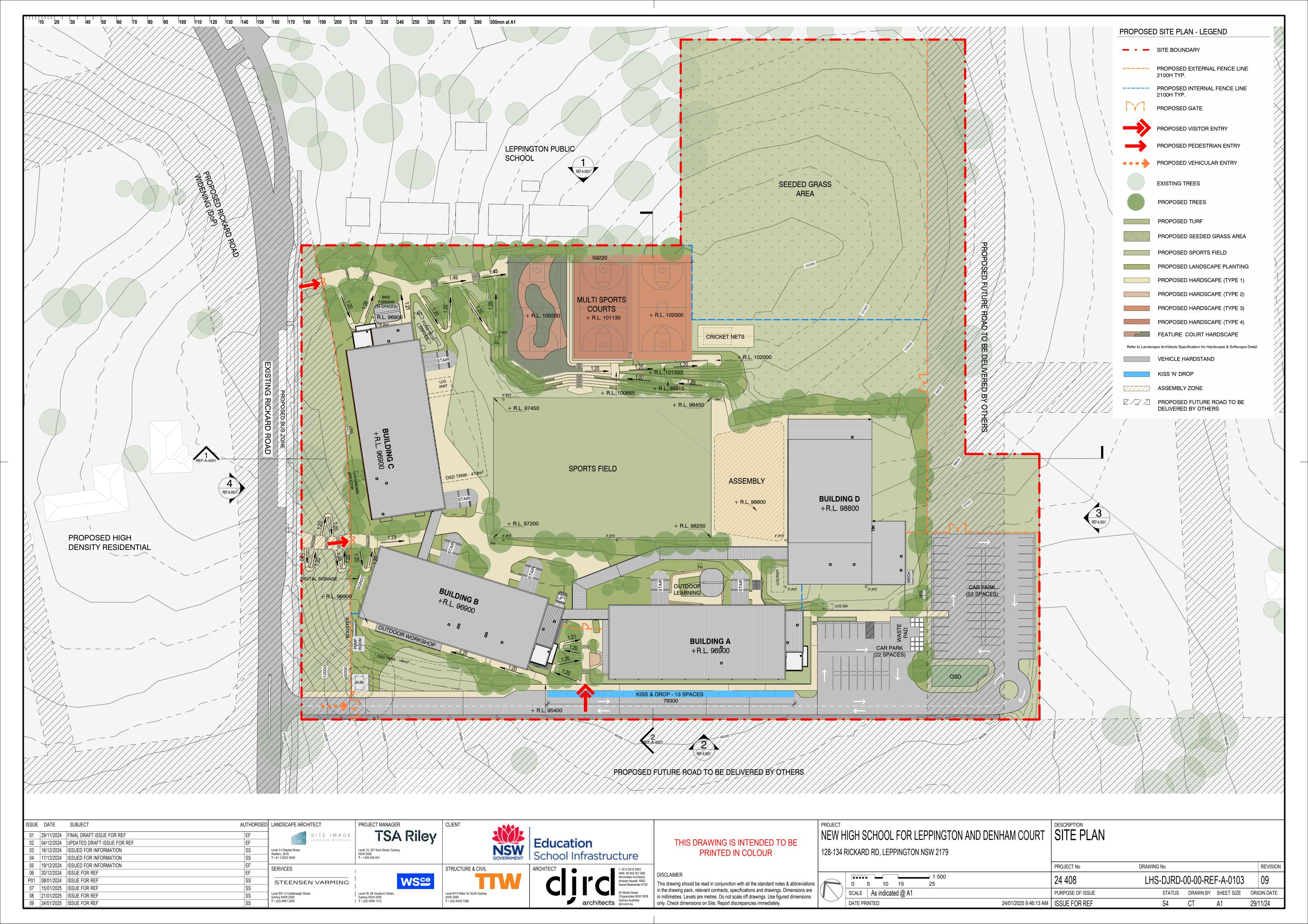
DRAWING LIST

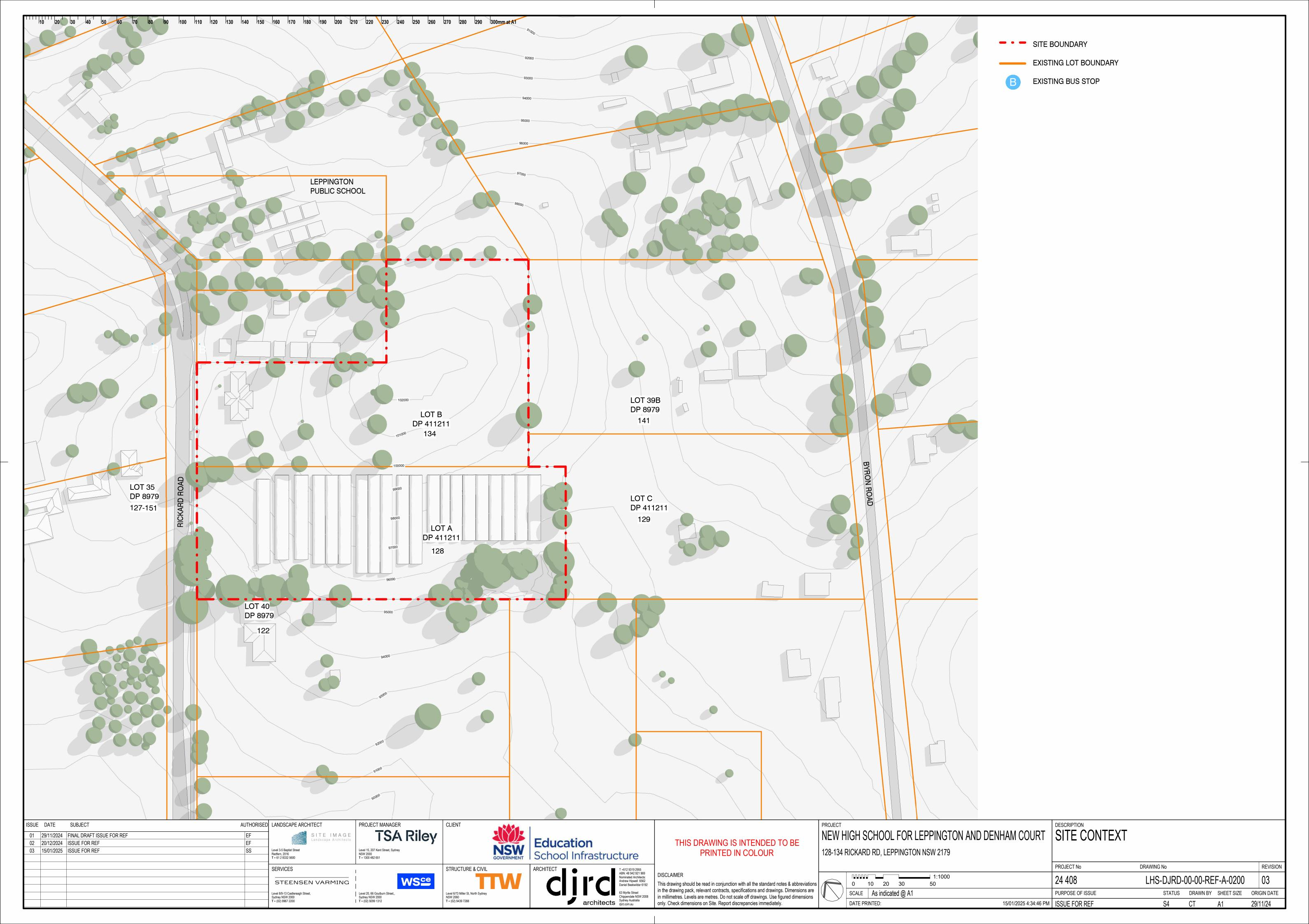
LHS-DJRD-00-00-REF-A-0000 1	COVER PAGE & DRAWING LIST
0000 - SITE	
LHS-DJRD-00-00-REF-A-0100	SITE SURVEY AND DEPOSITED PLAN
LHS-DJRD-00-00-REF-A-0101	EXISTING SITE PLAN
LHS-DJRD-00-00-REF-A-0102	DEMOLITION PLAN
LHS-DJRD-00-00-REF-A-0103	SITE PLAN
LHS-DJRD-00-00-REF-A-0200	SITE CONTEXT
LHS-DJRD-00-00-REF-A-0201	SITE CONSTRAINTS
LHS-DJRD-00-00-REF-A-0202	SITE OPPORTUNITIES
LHS-DJRD-00-00-REF-A-0203	SITE ANALYSIS
LHS-DJRD-00-00-REF-A-0230	SHADOW DIAGRAMS
LHS-DJRD-00-00-REF-A-0250	OVERALL GROUND FLOOR PLAN
LHS-DJRD-00-00-REF-A-0251	OVERALL LEVEL 1 FLOOR PLAN
LHS-DJRD-00-00-REF-A-0252	OVERALL LEVEL 2 FLOOR PLAN
LHS-DJRD-00-00-REF-A-0253	OVERALL ROOF PLAN
LHS-DJRD-00-00-REF-A-0260	GFA AREA CALCULATIONS
LHS-DJRD-00-00-REF-A-0300	CANOPY - TYPICAL DETAILS
LHS-DJRD-00-00-REF-A-0350	ENTRY SIGNAGE
LHS-DJRD-00-00-REF-A-8601	3D IMAGES - AERIAL
LHS-DJRD-00-00-REF-A-8602	3D IMAGES - ENTRY AND EXTERIOR FINISHES
18	
1000 - GA PLANS	
LHS-DJRD-B00A-GF-REF-A-1010	BUILDING A - GROUND FLOOR PLAN
LHS-DJRD-B00A-L1-REF-A-1011	BUILDING A - LEVEL 1 FLOOR PLAN
LHS-DJRD-B00A-L2-REF-A-1012	BUILDING A - LEVEL 2 FLOOR PLAN
LHS-DJRD-B00A-RF-REF-A-1013	BUILDING A - ROOF PLAN
LHS-DJRD-B00B-GF-REF-A-1020	BUILDING B - GROUND FLOOR PLAN
LHS-DJRD-B00B-L1-REF-A-1021	BUILDING B - LEVEL 1 FLOOR PLAN
LHS-DJRD-B00B-L2-REF-A-1022	BUILDING B - LEVEL 2 FLOOR PLAN
LHS-DJRD-B00B-RF-REF-A-1023	BUILDING B - ROOF PLAN
LHS-DJRD-B00C-GF-REF-A-1030	BUILDING C - GROUND FLOOR PLAN
LHS-DJRD-B00C-L1-REF-A-1031	BUILDING C - LEVEL 1 FLOOR PLAN
LHS-DJRD-B00C-L2-REF-A-1032	BUILDING C - LEVEL 2 FLOOR PLAN
LHS-DJRD-B00C-RF-REF-A-1033	BUILDING C - ROOF PLAN
LHS-DJRD-B00D-GF-REF-A-1040	BUILDING D - GROUND FLOOR PLAN
LHS-DJRD-B00D-RF-REF-A-1041	BUILDING D - ROOF PLAN
14	
3000 - ELEVATIONS	
LHS-DJRD-00-00-REF-A-3001	SITE ELEVATIONS
LHS-DJRD-B00A-ZZ-REF-A-3011	BUILDING A - ELEVATIONS - SHEET 1
LHS-DJRD-B00A-ZZ-REF-A-3012	BUILDING A - ELEVATIONS - SHEET 2
LHS-DJRD-B00B-ZZ-REF-A-3021	BUILDING B - ELEVATIONS - SHEET 1
LHS-DJRD-B00B-ZZ-REF-A-3022	BUILDING B - ELEVATIONS - SHEET 2
LHS-DJRD-B00C-ZZ-REF-A-3031	BUILDING C - ELEVATIONS - SHEET 1
LHS-DJRD-B00C-ZZ-REF-A-3032	BUILDING C - ELEVATIONS - SHEET 1
LHS-DJRD-B00D-ZZ-REF-A-3041	BUILDING D - ELEVATIONS - SHEET 2
LHS-DJRD-B00D-ZZ-REF-A-3042	BUILDING D - ELEVATIONS - SHEET 1 BUILDING D - ELEVATIONS - SHEET 2
9	BUILDING D - ELEVATIONS - STIEET 2
ADDO CECTIONS	
4000 - SECTIONS	CITE CECTIONS
LHS-DJRD-00-00-REF-A-4001	SITE SECTIONS
LHS-DJRD-B00A-ZZ-REF-A-4011	BUILDING A - SECTIONS - SHEET 1
LHS-DJRD-B00B-ZZ-REF-A-4021	BUILDING B - SECTIONS - SHEET 1
LHS-DJRD-B00C-ZZ-REF-A-4031	BUILDING C - SECTIONS - SHEET
	BUILDING D - SECTIONS - SHEET 1
LHS-DJRD-B00D-ZZ-REF-A-4041	
LHS-DJRD-B00D-ZZ-REF-A-4041 LHS-DJRD-B00D-ZZ-REF-A-4042 6	BUILDING D - SECTIONS - SHEET 2

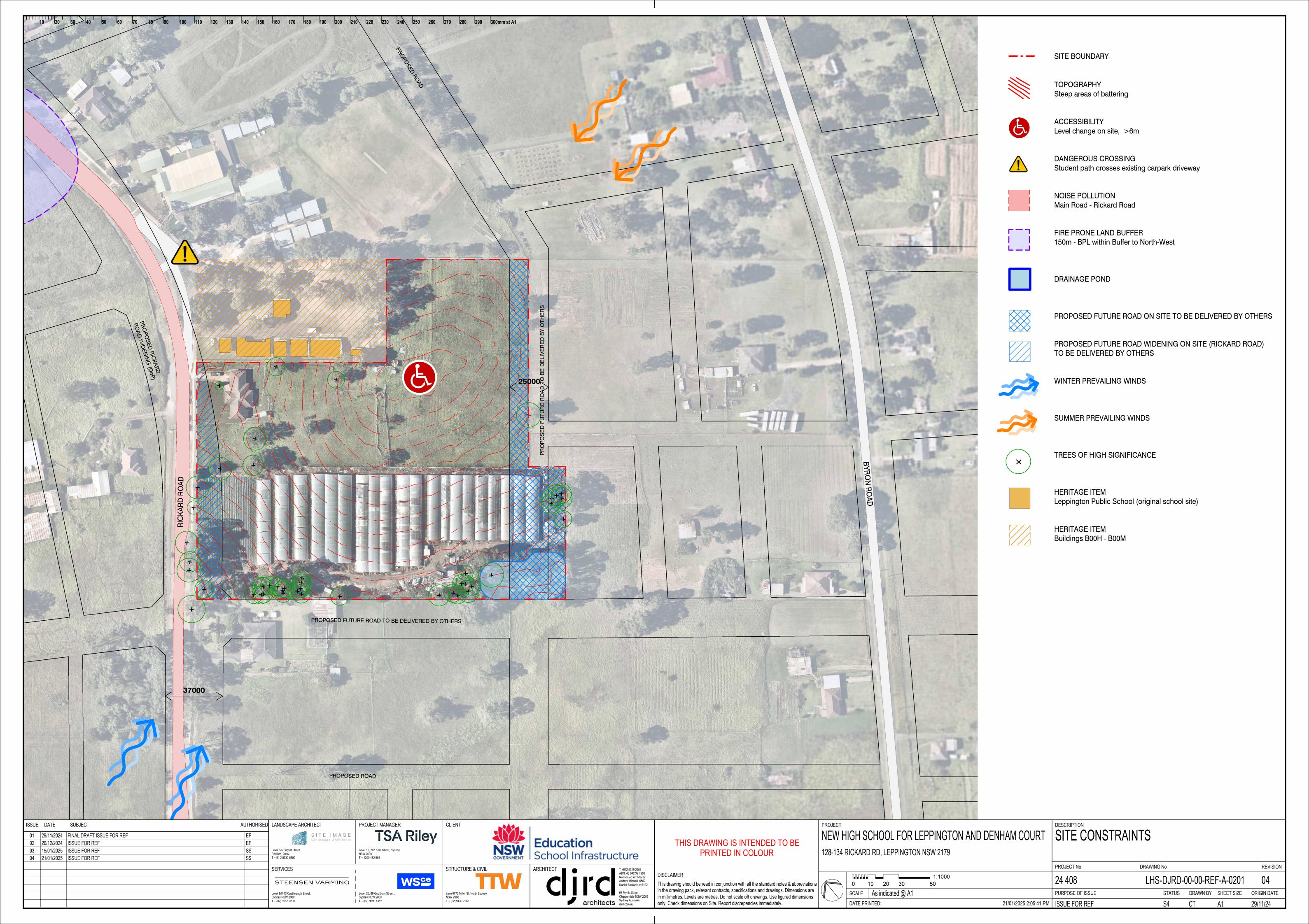


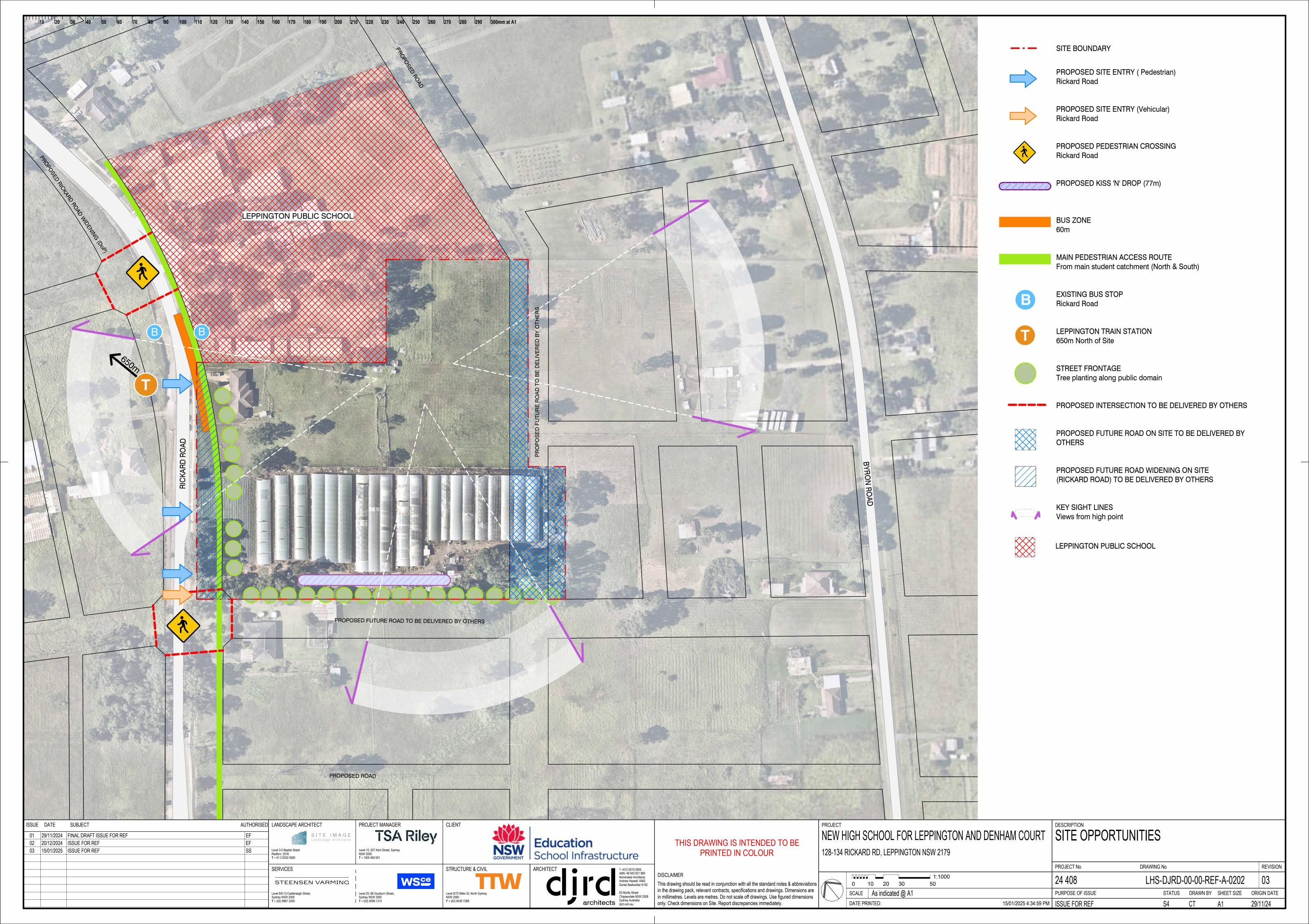


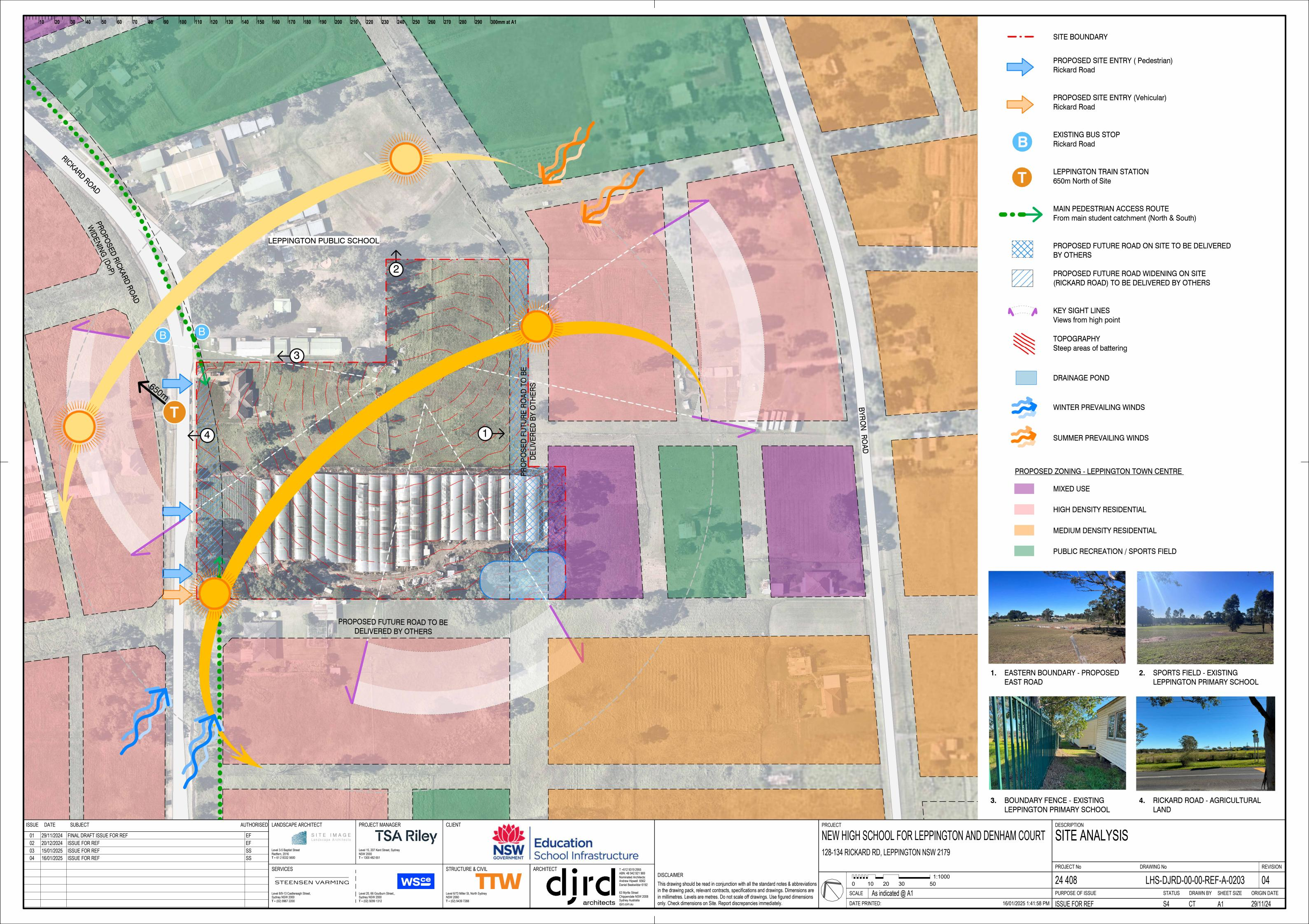




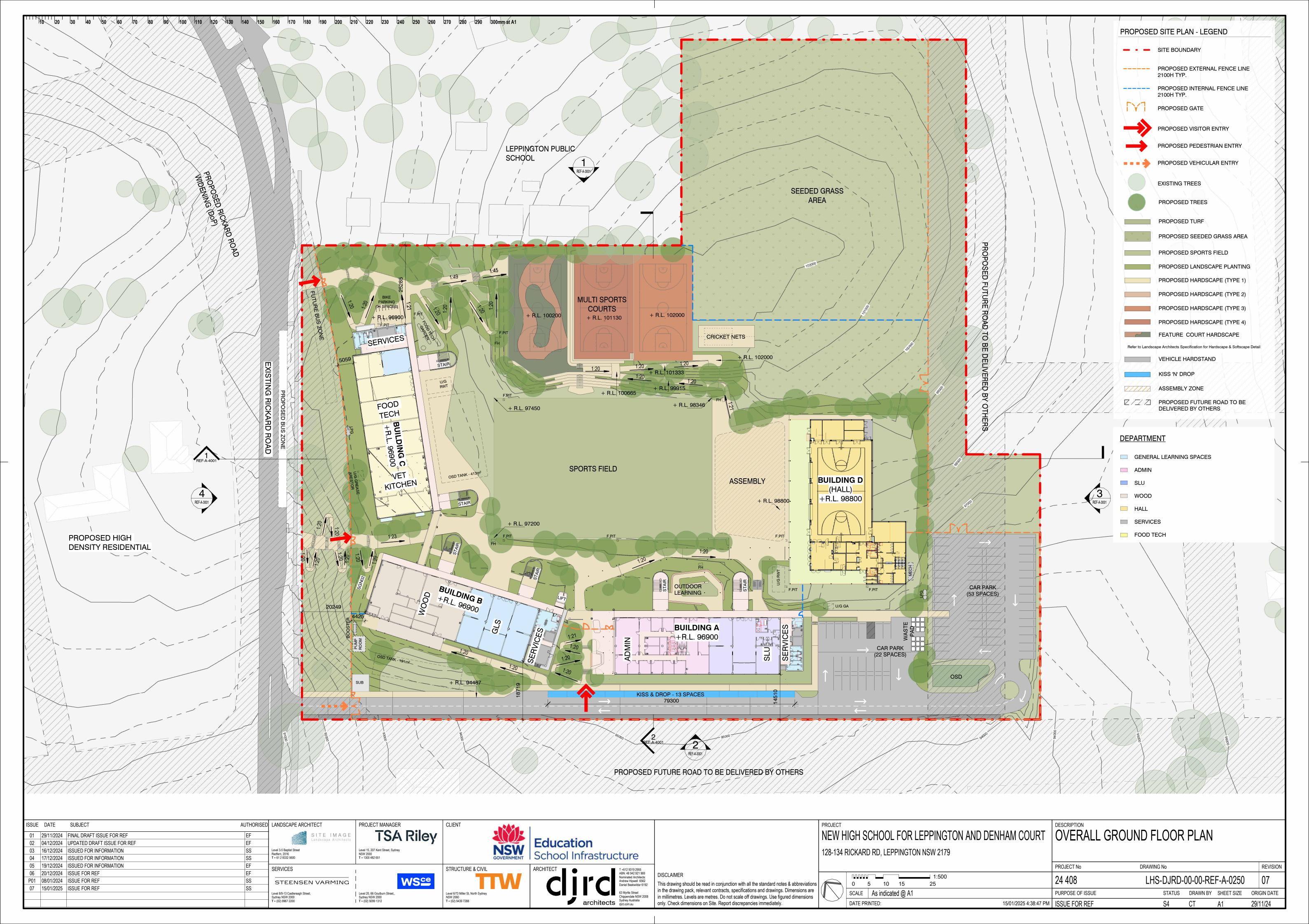


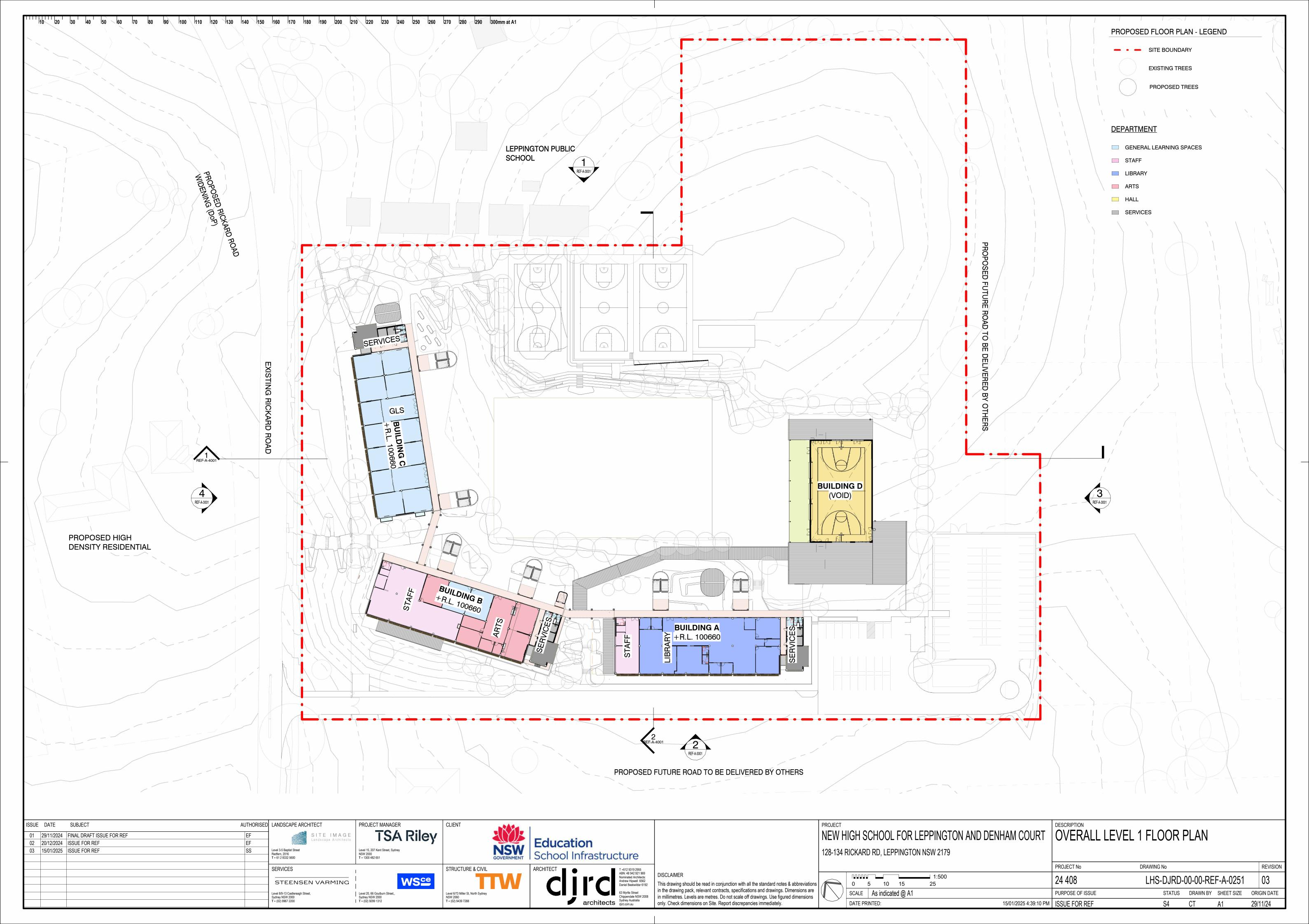


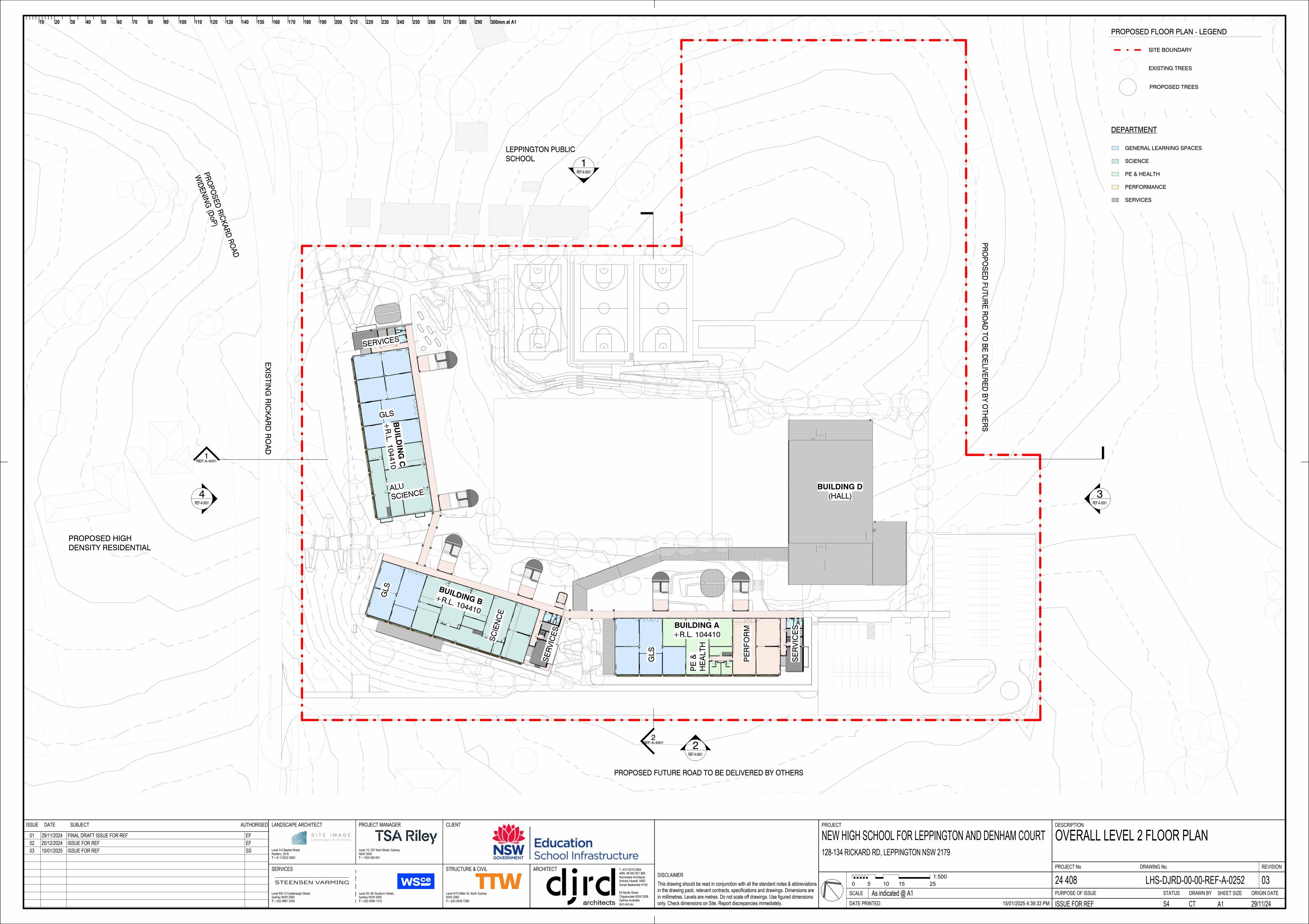


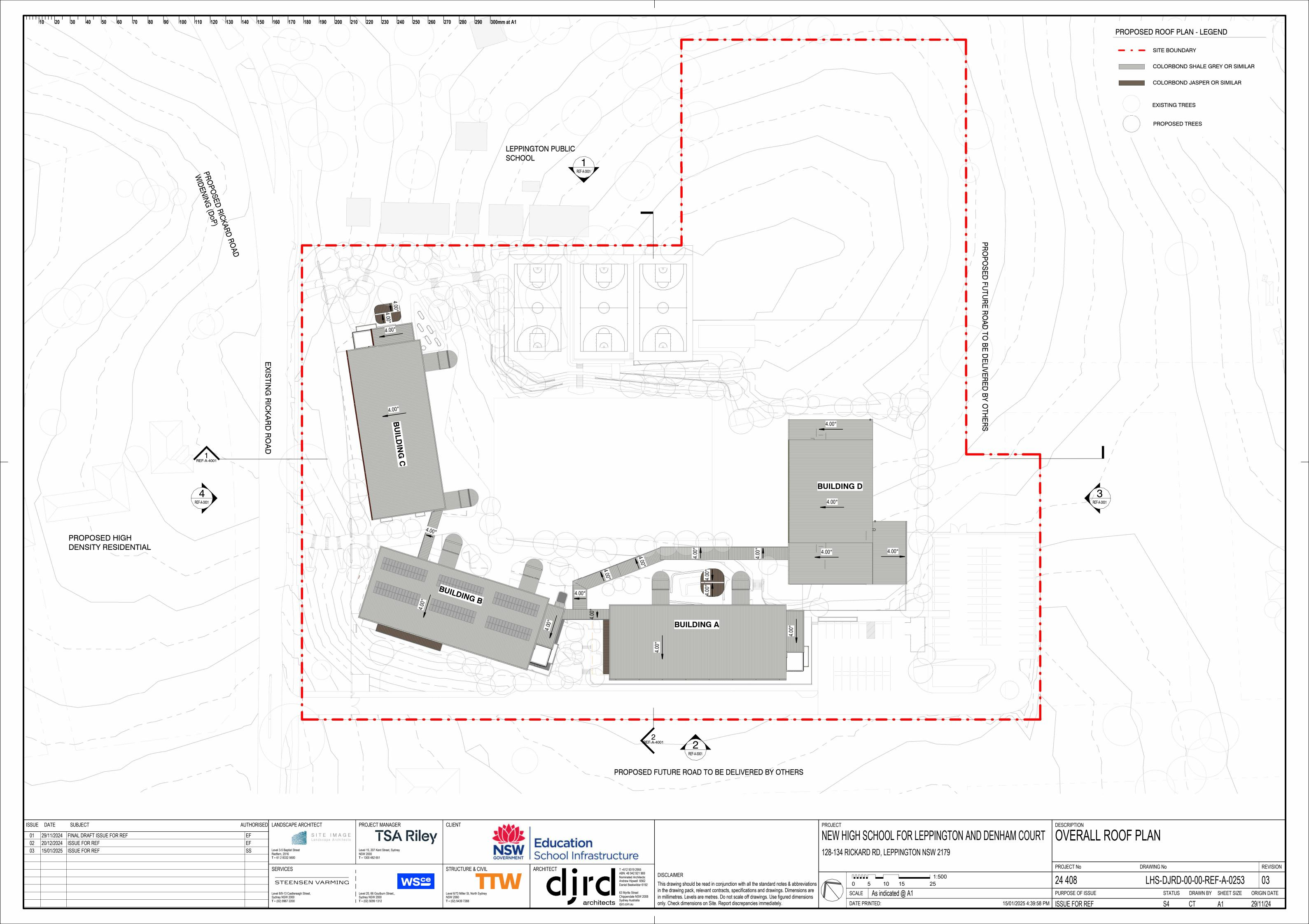


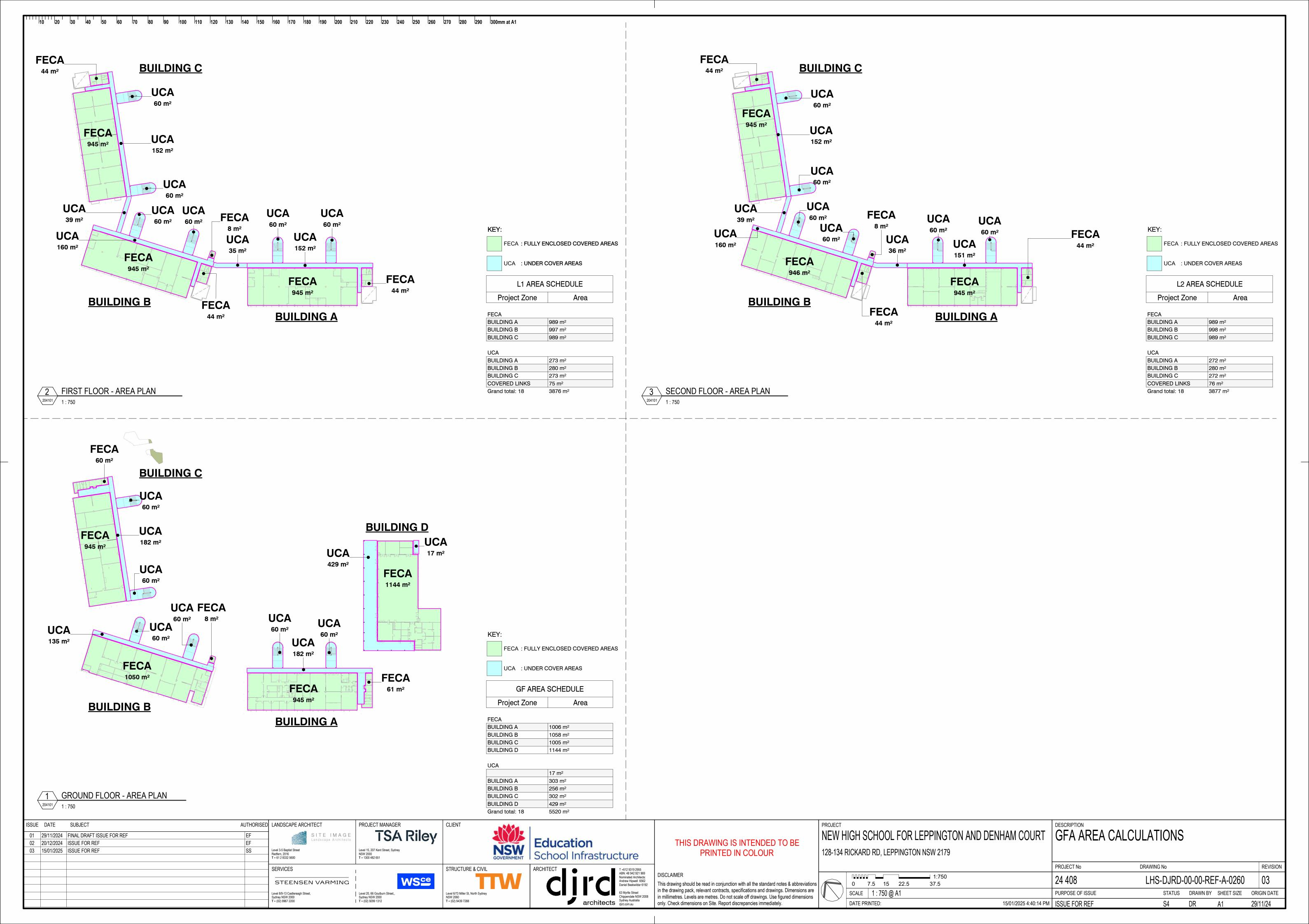


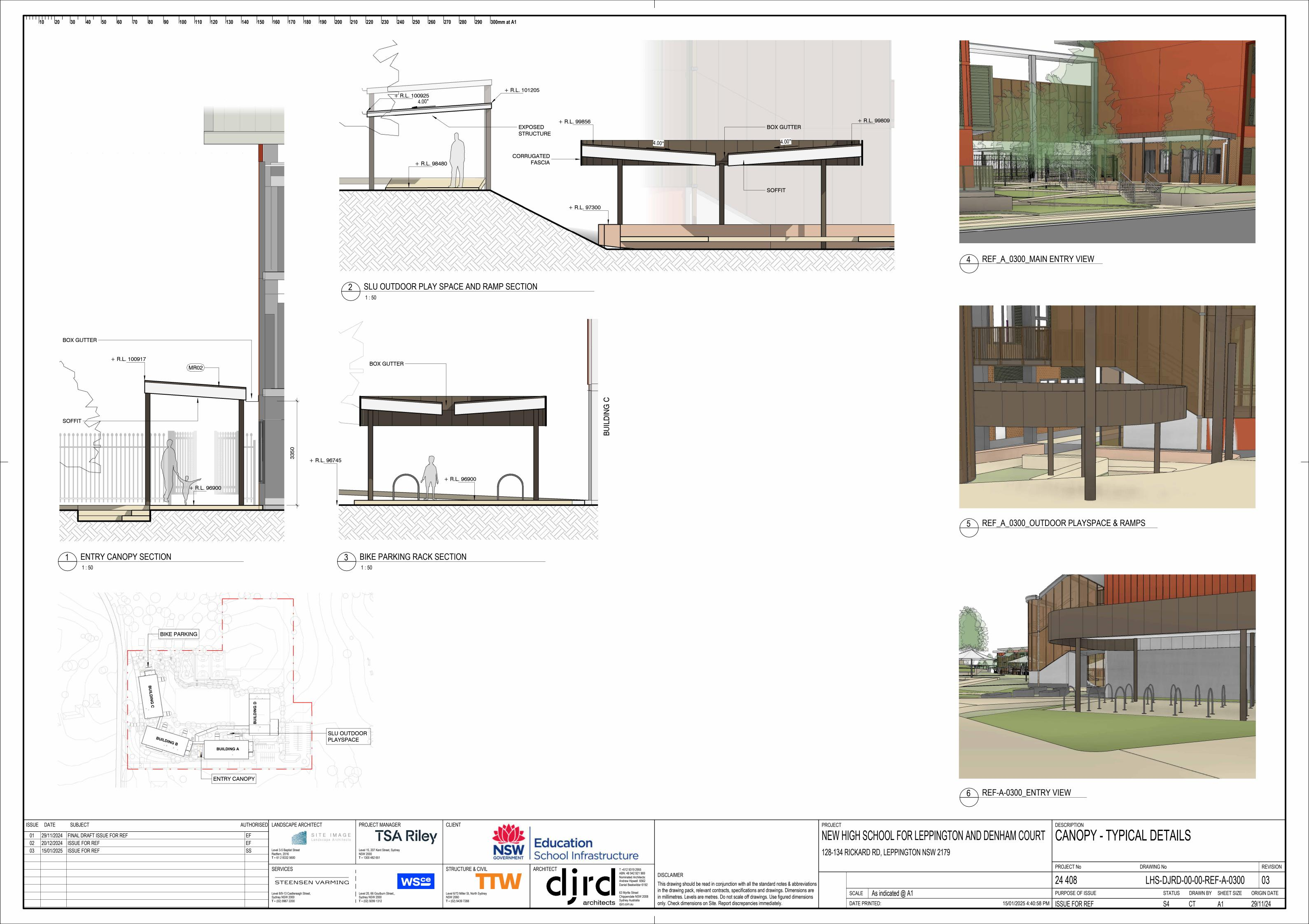


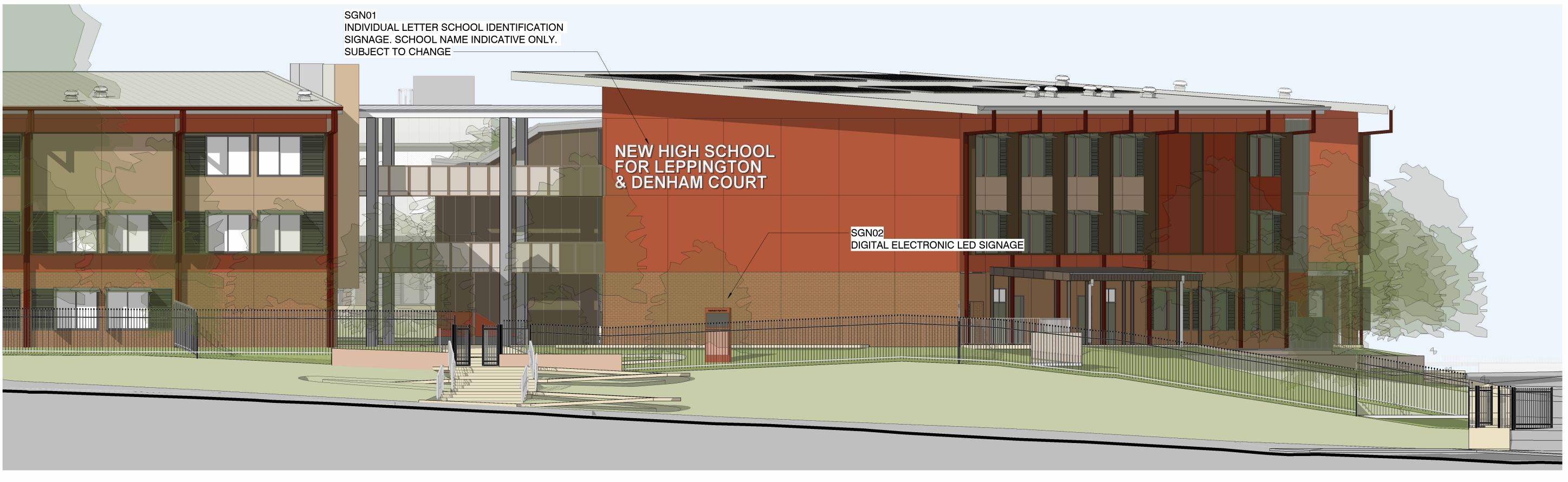




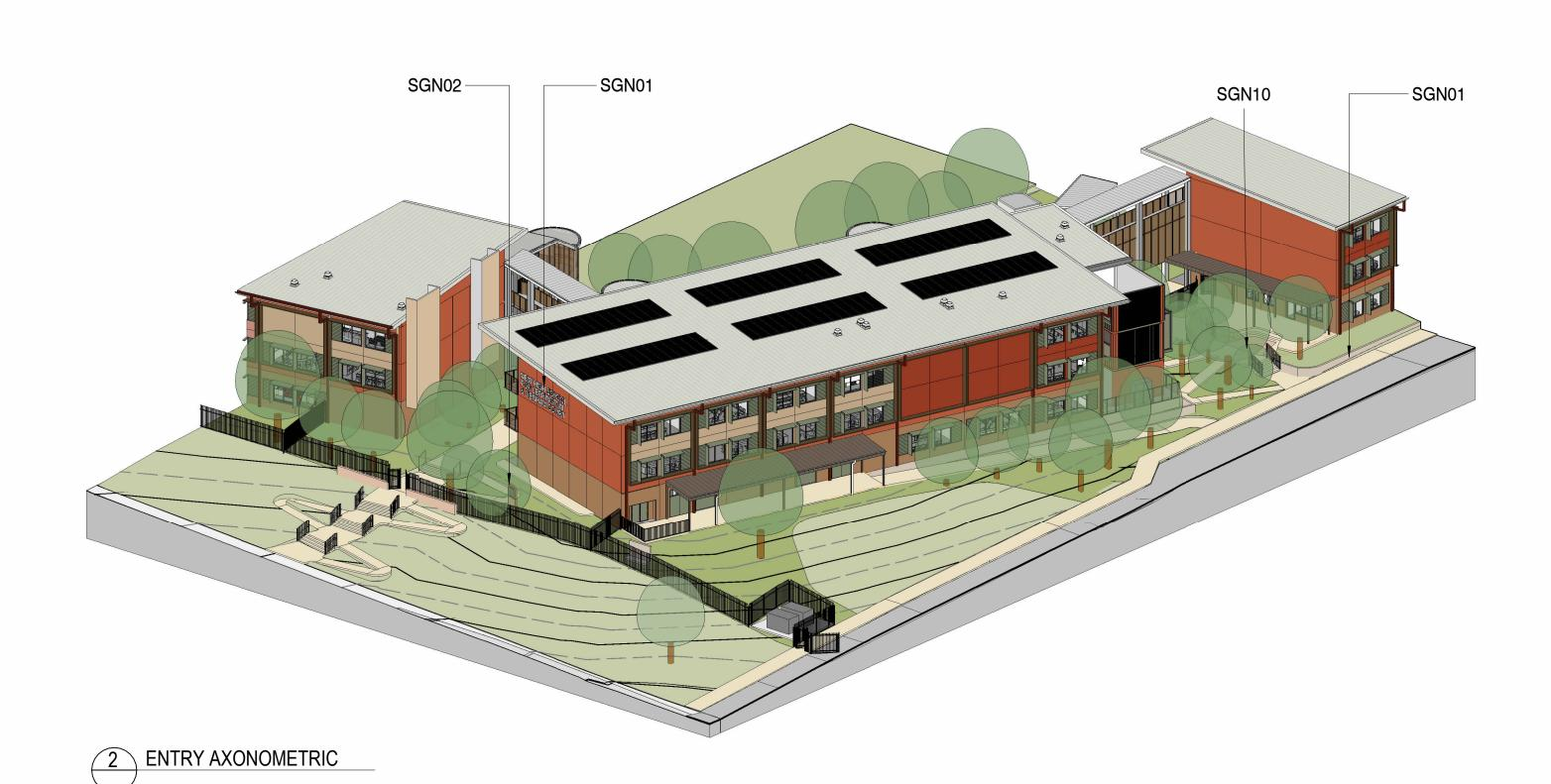









1 SITE ELEVATION - WEST





ACKNOWLEDGEMENT OF COUNTRY SIGNAGE

ISSUE	DATE	SUBJECT	AUTHORISED	LANDSCAPE ARCHIT
01	29/11/2024	FINAL DRAFT ISSUE FOR REF	EF	S
02	20/12/2024	ISSUE FOR REF	EF	
03	15/01/2025	ISSUE FOR REF	SS	Level 3-5 Baptist Street Redfern, 2016
				T + 61 2 8332 5600
				SERVICES
				OLIVIOLO
				STEENSEN
				Level 8/9-13 Castlereagh Street, Sydney NSW 2000
				T + (02) 9967 2200

AUTHORISED

LANDSCAPE ARCHITECT

SITE IMAGE
Landscape Architects

SS

Level 3-5 Baptist Street
Redfern, 2016
T+61 2 8332 5600

SERVICES

STEENSEN VARMING

PROJECT MANAGER

TSA Ri

Level 15, 207 Kent Street, Sydney
NSW 2000
T+1300 482 651

WS

Level 20, 66 Goulburn Street,, Sydney NSW 2000 T + (02) 9299 1312



Level 6/73 Miller St, North Sydney NSW 2060 T + (02) 9439 7288 Education
School Infrastructure

ARCHITECT T+612 9319 2955



DISCLAIMER

This drawing should be read in conjunction with all the standard notes & abbreviations in the drawing pack, relevant contracts, specifications and drawings. Dimensions are in millimetres. Levels are metres. Do not scale off drawings. Use figured dimensions only. Check dimensions on Site. Report discrepancies immediately.

NEW HIGH SCHOOL FOR LEPPINGTON AND DENHAM COURT	D
128-134 RICKARD RD, LEPPINGTON NSW 2179	

ENTRY SIGNAGE	
PROJECT No	DRAWING No
24 408	LHS-DJRD-00-00-REF-A-

			PROJECT No	DRAWING No		REVISIO
			24 408	LHS-DJRD-00-0	00-REF-A-035	0 03
SCALE	1 : 100 @ A1		PURPOSE OF ISSUE	STATUS DR.	AWN BY SHEET SIZE	ORIGIN DATE
DATE PRI	NTED:	15/01/2025 4:41:43 PM	ISSUE FOR REF	S4 CT	- A1	29/11/24



1 : 500 SITE ELEVATION - NORTH



2 SITE ELEVATION - SOUTH 1:500



3 SITE ELEVATION - EAST 1:500



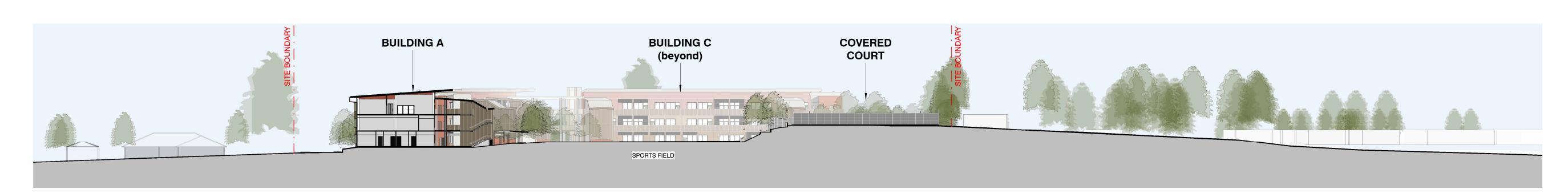
4 SITE ELEVATION - WEST 1:500

ISSUE DATE SUBJECT 01 29/11/2024 FINAL DRAFT ISSUE FOR REF 02 20/12/2024 ISSUE FOR REF 03 15/01/2025 ISSUE FOR REF	EF EF	D LANDSCAPE ARCHITECT SITE IMAGE Landscape Architects Level 3-5 Baptist Street Redfern, 2016 T+612 8332 5600	PROJECT MANAGER TSA Riley Level 15, 207 Kent Street, Sydney NSW 2000 T + 1300 482 651	NSW	Education School Infrastructure		NEW HIGH SCHOOL FOR LEPPINGTON AND 128-134 RICKARD RD, LEPPINGTON NSW 2179	ND DENHAM COURT	SITE ELEVAT	IONS	
		SERVICES		STRUCTURE & CIVIL	ARCHITECT T+612 9319 2955 ABN: 48 942 921 969	-			PROJECT No	DRAWING No	REVISION
		STEENSEN VARMING	WSce	TTW	ABN: 48 942 921 969 Nominated Artle 6562 Andrew Hipwell 6562 Daniel Beekwilder 6192	DISCLAIMER This drawing should be read in conjunction with all the standard notes & abbreviations	1:500 0 5 10 15 25		24 408	LHS-DJRD-00-00-REF-A-3001	03
		Level 8/9-13 Castlereagh Street, Sydney NSW 2000 T + (02) 9967 2200	Level 20, 66 Goulburn Street,, Sydney NSW 2000 T + (02) 9299 1312	Level 6/73 Miller St, North Sydney	63 Myrtle Street Chipoendale NSW 2008	in the drawing pack, relevant contracts, specifications and drawings. Dimensions are	SCALE 1:500 @ A1		PURPOSE OF ISSUE	STATUS DRAWN BY SHEET SIZE	ORIGIN DATE
		T + (02) 9967 2200	T + (02) 9299 1312	NSW 2060 T + (02) 9439 7288	architects Sydney Australia djrd.com.au	only. Check dimensions on Site. Report discrepancies immediately.	DATE PRINTED:	15/01/2025 4:43:15 PM	ISSUE FOR REF	S4 AL A1	29/11/24



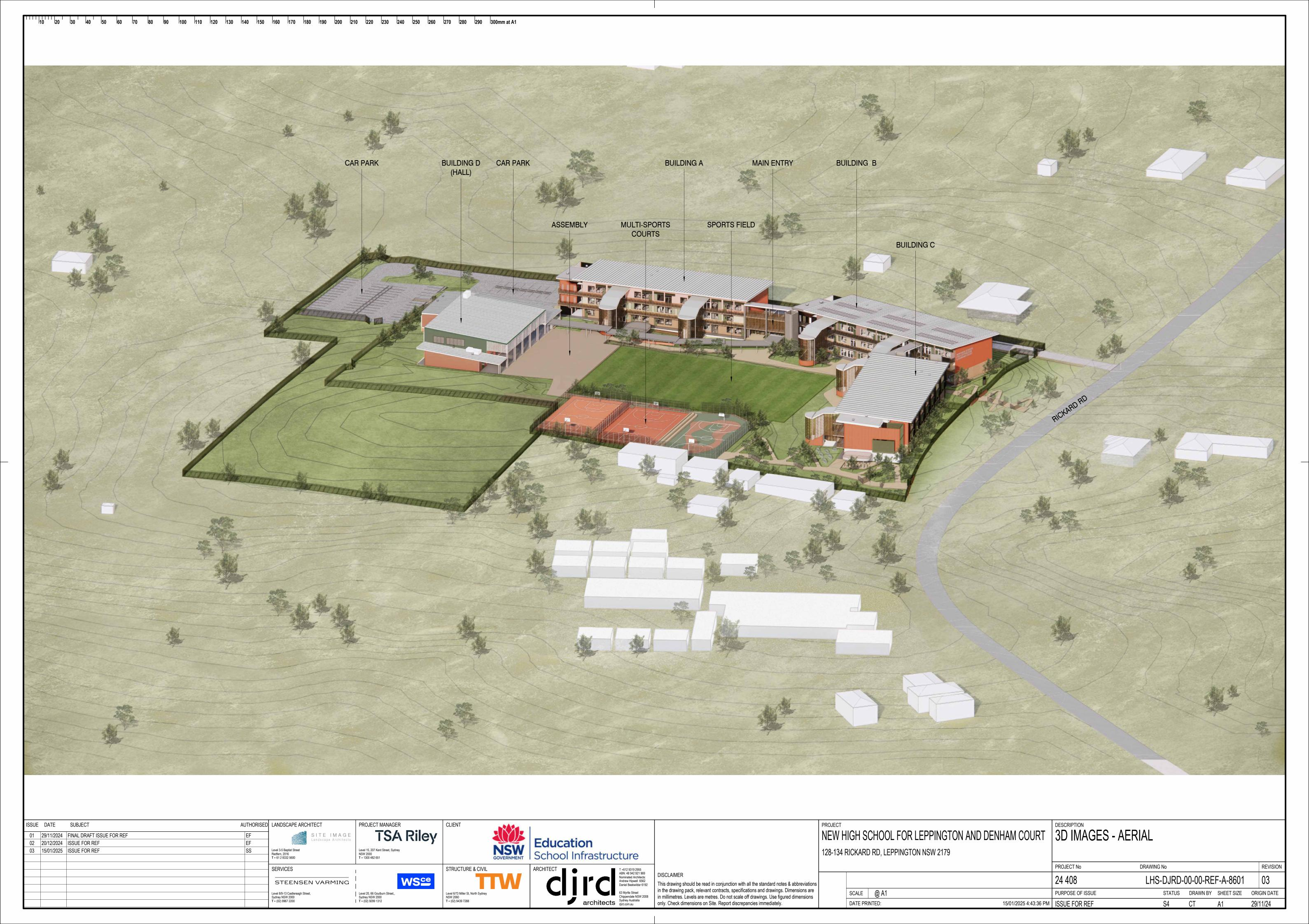
1 SITE SECTION 01 1:500

10 20 30 40 50 60 70 80 90 100 110 120 130 140 150 160 170 180 190 200 210 220 230 240 250 260 270 280 290 300mm at A1



2 SITE SECTION 02 1:500

ISSUE DATE	SUBJECT AUTHOR	RISED LANDSCAPE ARCHITECT	PROJECT MANAGER	CLIENT	.1		ROJECT		DESCRIPTION		
02 20/12/2024	FINAL DRAFT ISSUE FOR REF EF ISSUE FOR REF EF	SITE IMAGE Landscape Architects	TSA Riley		Education	N	EW HIGH	I SCHOOL FOR LEPPINGTON AND DENHAM COURT	SITE SECTIONS		
03 15/01/2025	5 ISSUE FOR REF SS	Level 3-5 Baptist Street Redfern, 2016 T + 61 2 8332 5600	Level 15, 207 Kent Street, Sydney NSW 2000 T + 1300 482 651	NSW GOVERNMENT	School Infrastructure	12	28-134 RICK	ARD RD, LEPPINGTON NSW 2179			
		SERVICES	1	STRUCTURE & CIVIL	ARCHITECT T +612 9319 2955 ABN: 48 942 921 969				PROJECT N₀	DRAWING No	REVISION
		STEENSEN VARMING	WSce	TTW	ABN: 48 942 921 969 Nominated Architects: Andrew Hipwell 6562 Daniel Beekwilder 6192	DISCLAIMER This drawing should be read in conjunction with all the standard notes & abbreviations	П.П. О	1:500 5 10 15 25	24 408	LHS-DJRD-00-00-REF-A-4001	03
		Level 8/9-13 Castlereagh Street, Sydney NSW 2000 T + (02) 9967 2200	Level 20, 66 Goulburn Street,, Sydney, NSW 2000 T + (02) 9299 1312	Level 6/73 Miller St, North Sydney	63 Myrtle Street Chiopendale NSW 2008	in the drawing pack, relevant contracts, specifications and drawings. Dimensions are in millimetres. Levels are metres. Do not scale off drawings. Use figured dimensions	SCAI	LE 1:500 @ A1	PURPOSE OF ISSUE	STATUS DRAWN BY SHEET SIZE	ORIGIN DATE
		T + (02) 9967 2200	T + (02) 9299 1312	NSW 2060 T + (02) 9439 7288	architects Sydney Australia djrd.com.au	only. Check dimensions on Site. Report discrepancies immediately.	DATE	E PRINTED: 15/01/2025 4:43:31 PM	ISSUE FOR REF	S4 AL A1	29/11/24












COLOUR THROUGH PROFILED METAL ROOFING CFC CLADDING




PROFILED METAL ROOFING FEATURE ROOF



POWDERCOATED METAL SUNHOOD



POWDERCOATED METAL FRAMING




BALUSTRADE GALVANISED



BALUSTRADE/SCREEN PERFORATED,





PAINT




















3D IMAGES - ENTRY AND EXTERIOR FINISHES

SUE	DATE	SUBJECT A	UTHORISED	LANDSCAPE ARCHITECT	
01	29/11/2024	FINAL DRAFT ISSUE FOR REF	EF	SIT	EIN
02	20/12/2024	ISSUE FOR REF	EF	Lands	cape Ar
03	15/01/2025	ISSUE FOR REF	SS	Level 3-5 Baptist Street Redfern, 2016	
				T + 61 2 8332 5600	
				SERVICES	
				STEENSEN VA	۱RM
				1 10/0400 # 100	
				Level 8/9-13 Castlereagh Street, Sydney NSW 2000	
				T + (02) 9967 2200	





Level 20, 66 Goulburn Street,, Sydney NSW 2000 T + (02) 9299 1312

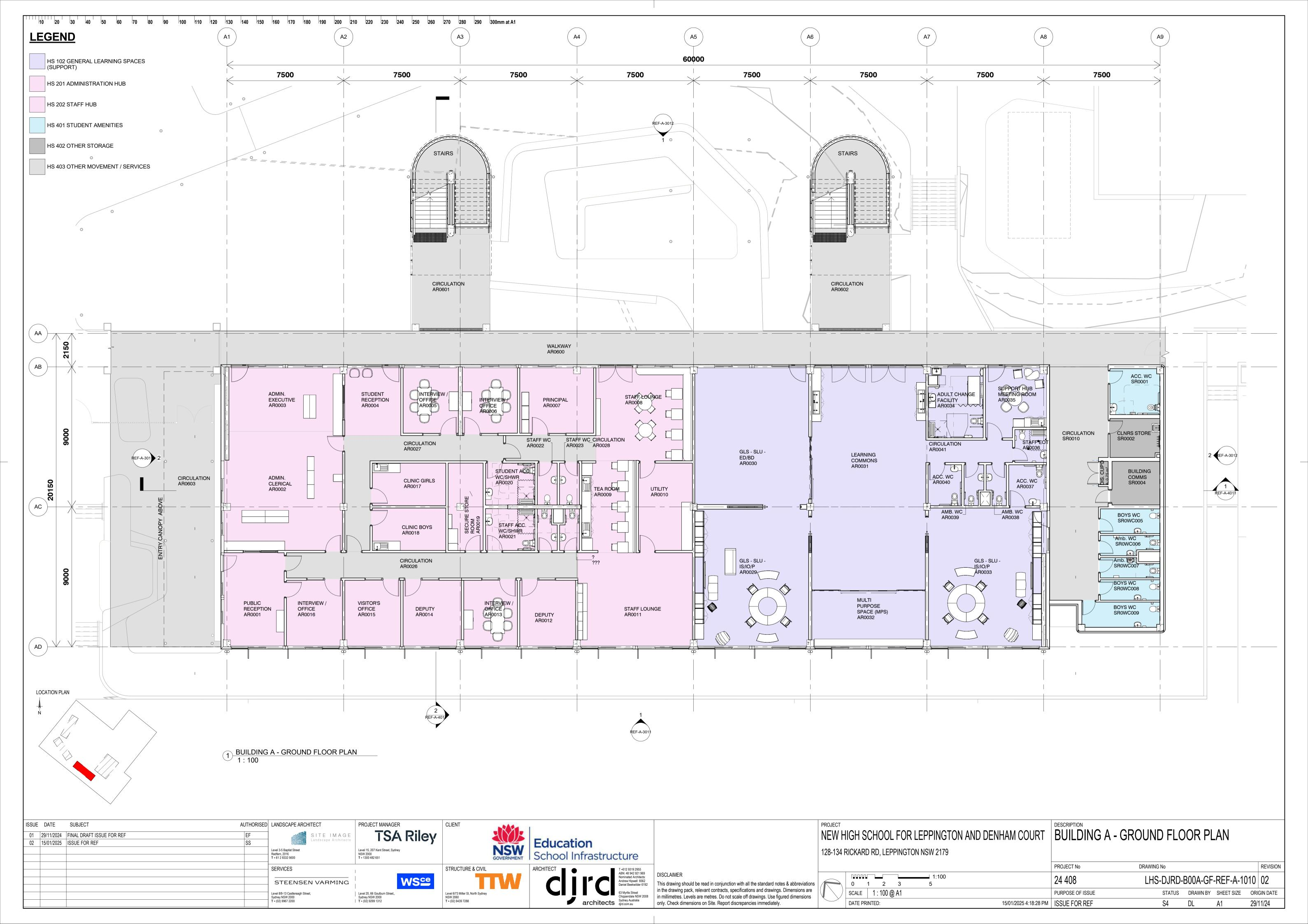


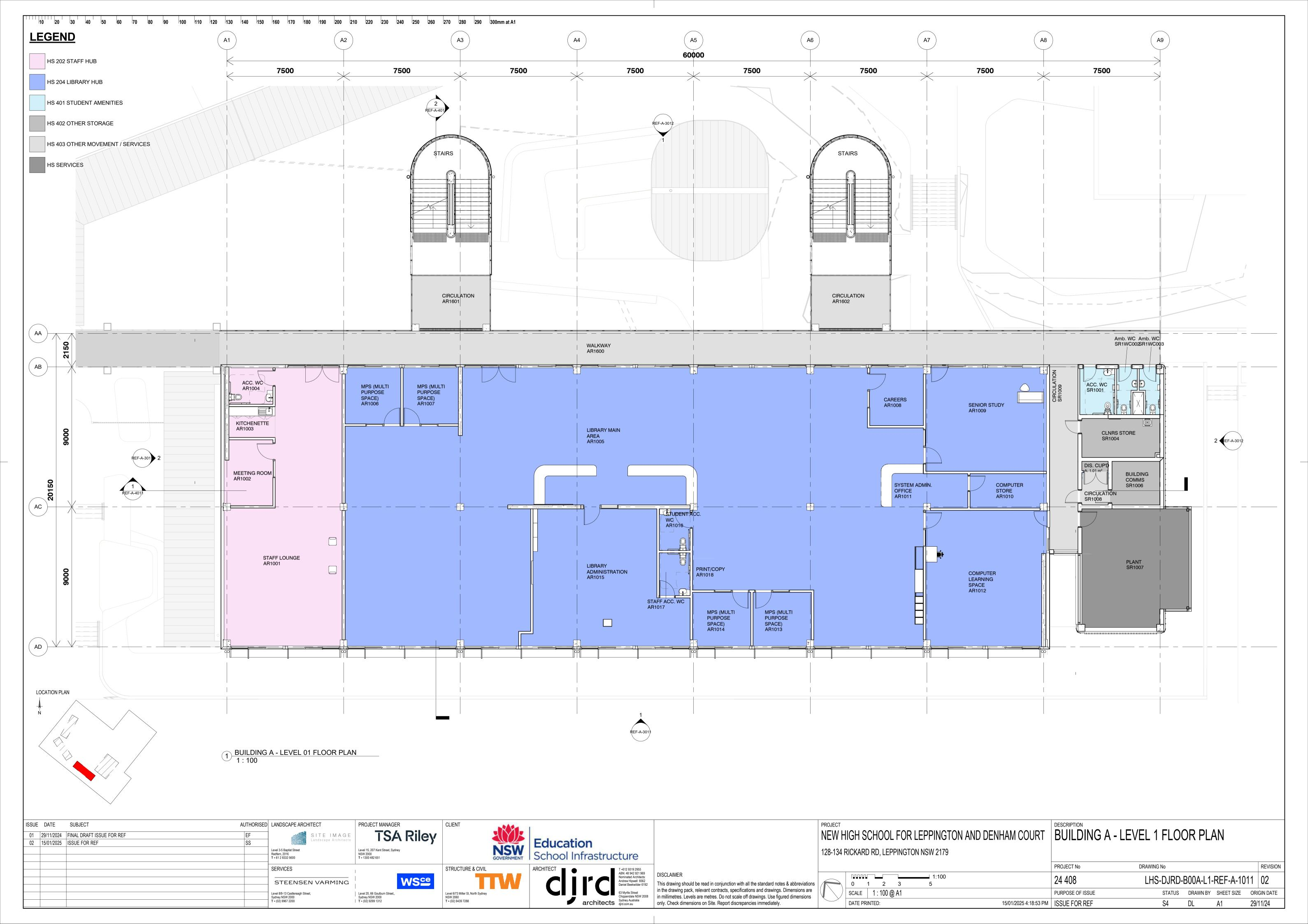
Level 6/73 Miller St, North Sydney NSW 2060 T + (02) 9439 7288

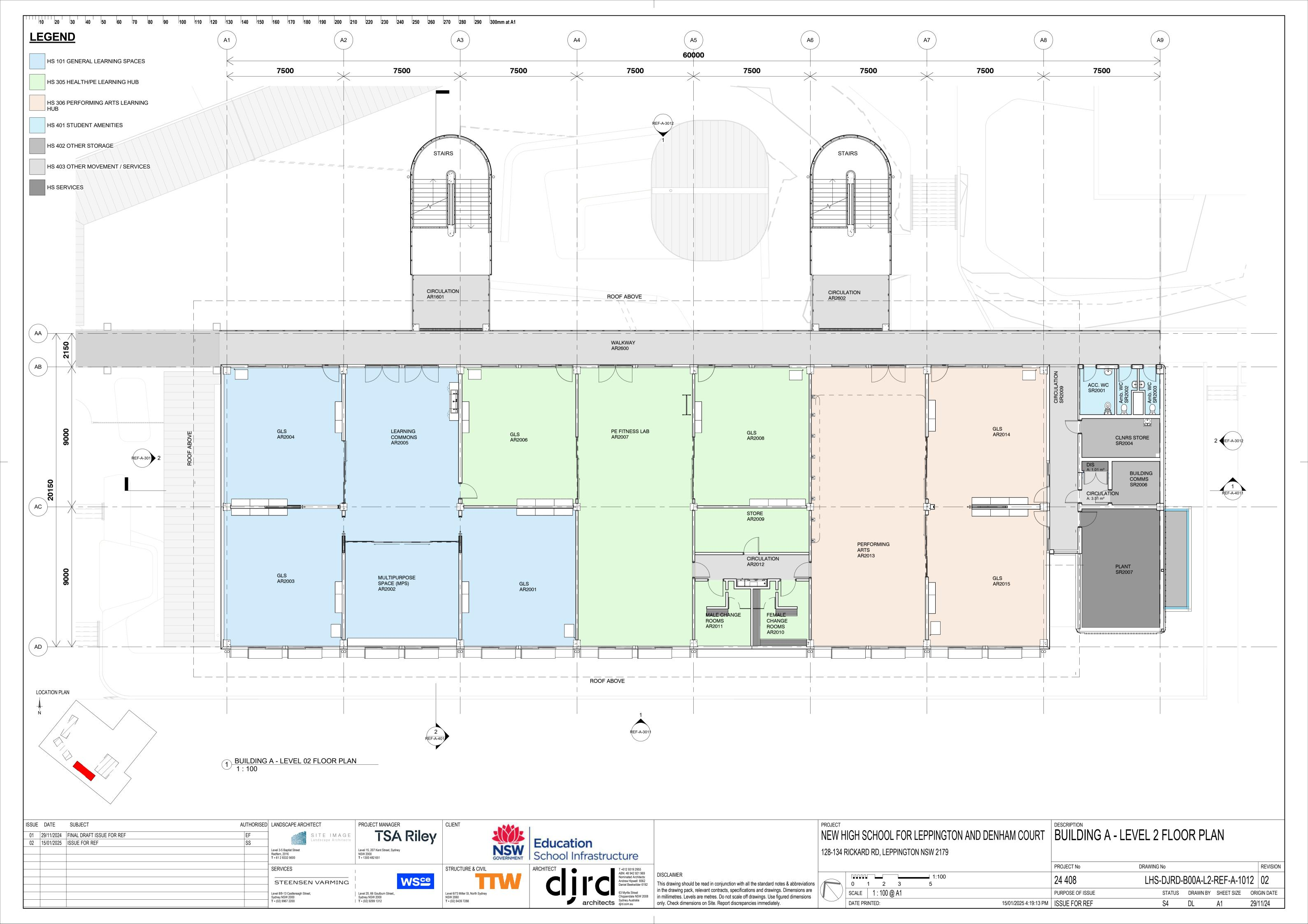
Education School Info		ture
ARCHITECT C	I'Cl architects	T +612 9319 2955 ABN: 48 942 921 969 Nominated Architects: Andrew Hipwell 6562 Daniel Beekwilder 6192 63 Myrtle Street Chippendale NSW 2008 Sydney Australia djrd.com.au

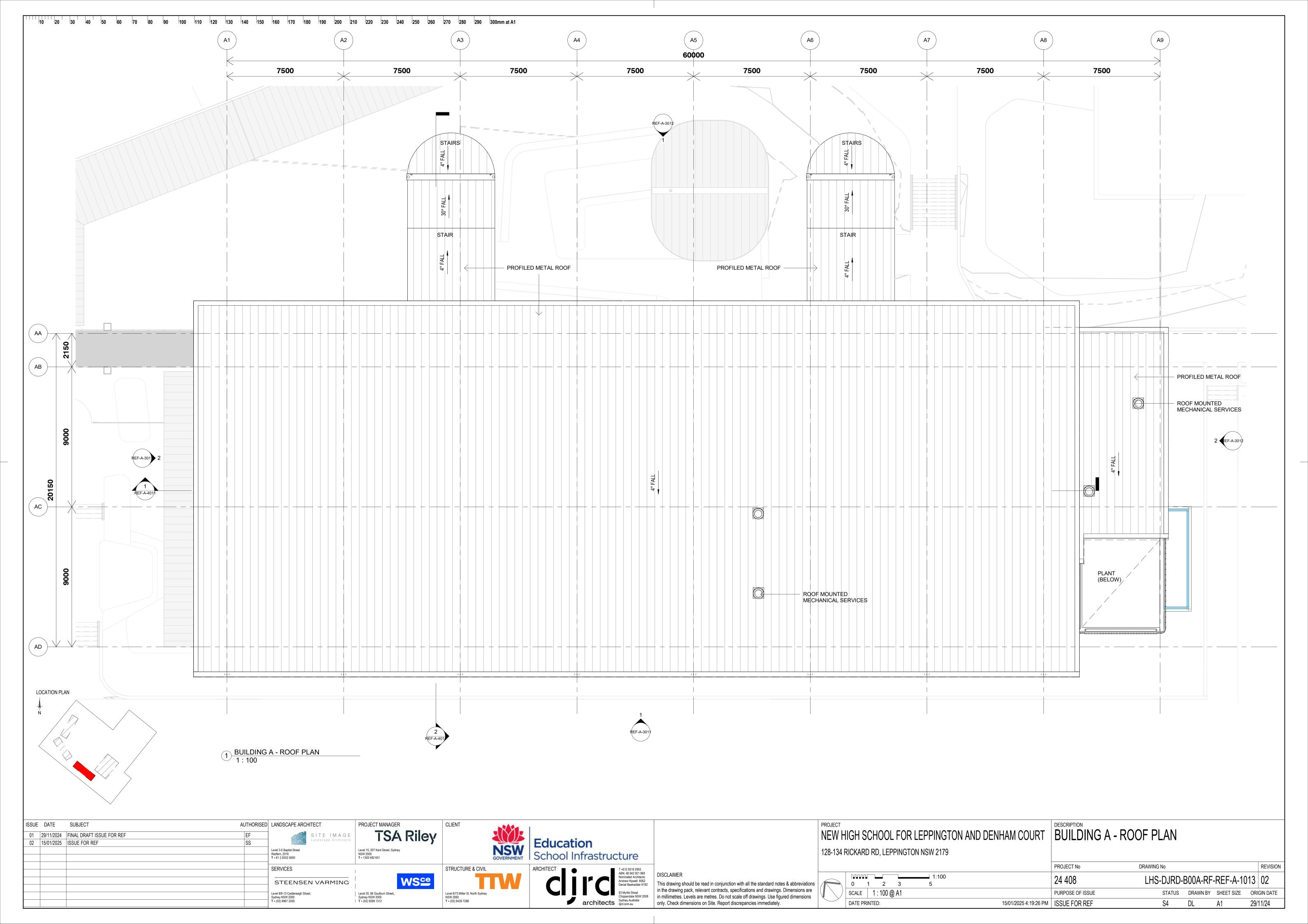
	_
DISCLAIMER	
This drawing should be read in conjunction with all the standard notes & abbreviations	
in the drawing pack, relevant contracts, specifications and drawings. Dimensions are	ĺ
in millimetres. Levels are metres. Do not scale off drawings. Use figured dimensions	
only. Check dimensions on Site. Report discrepancies immediately.	

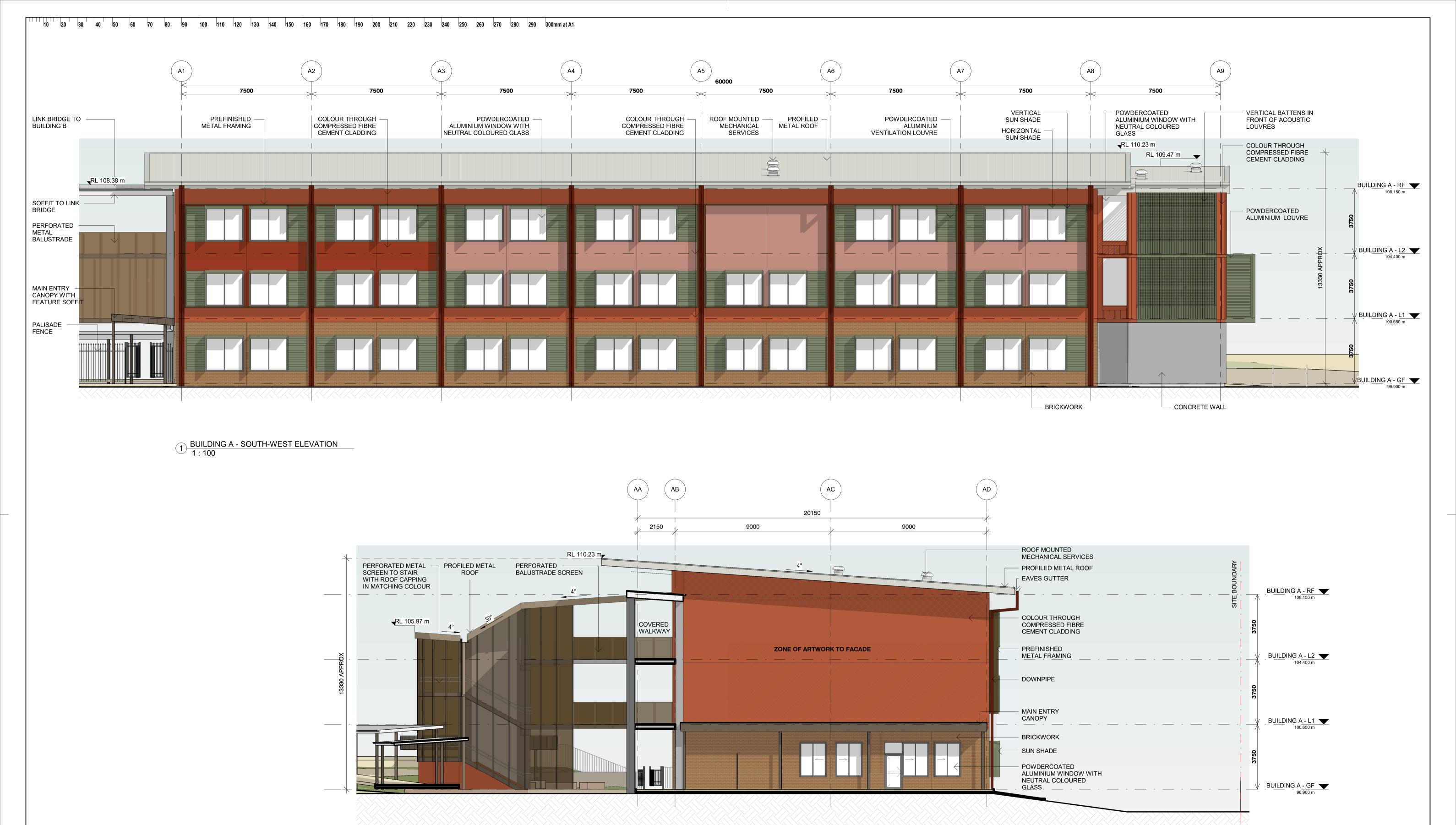
	PROJECT No	DRAWING No		REVISION
	24 408	LHS-DJRD-00-	-00-REF-A-8602	03
SCALE @ A1	PURPOSE OF ISSUE	STATUS D	RAWN BY SHEET SIZE	ORIGIN DATE
DATE PRINTED: 15/01/2025 4:43:	40 PM ISSUE FOR REF	S4 C	T A1	29/11/24



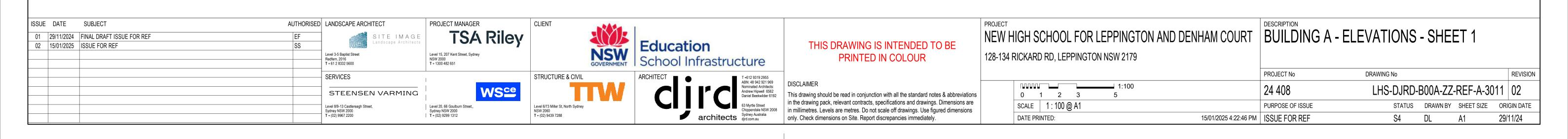






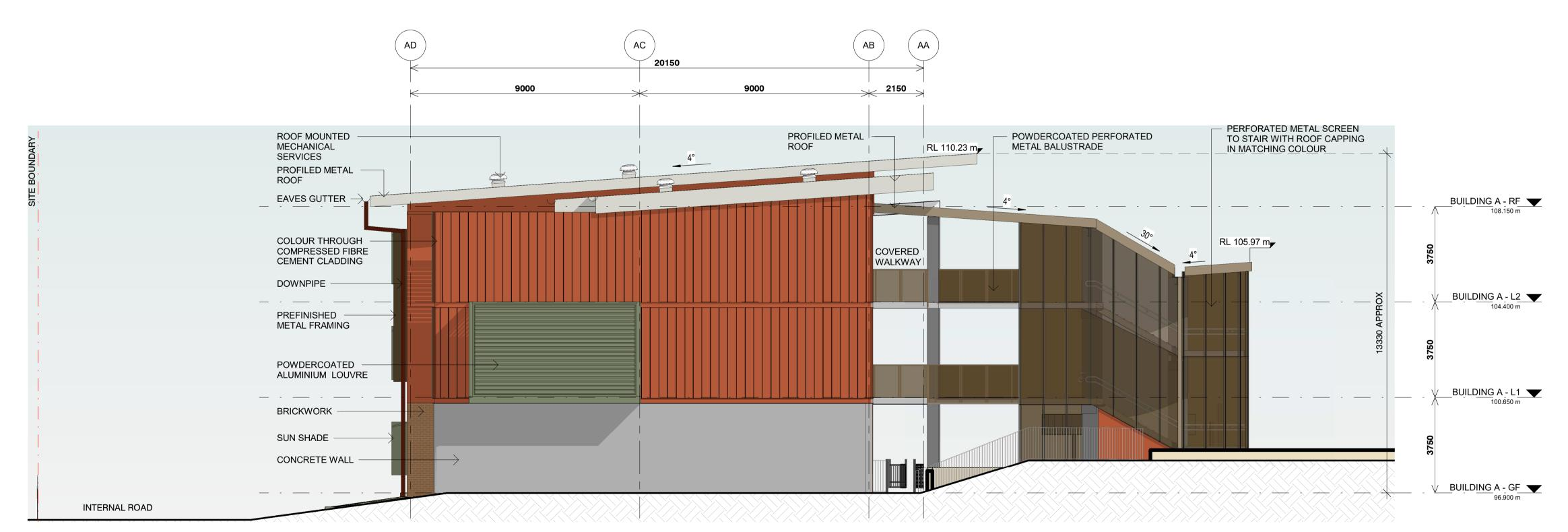


2 BUILDING A-SOUTH-EAST ELEVATION 1: 100

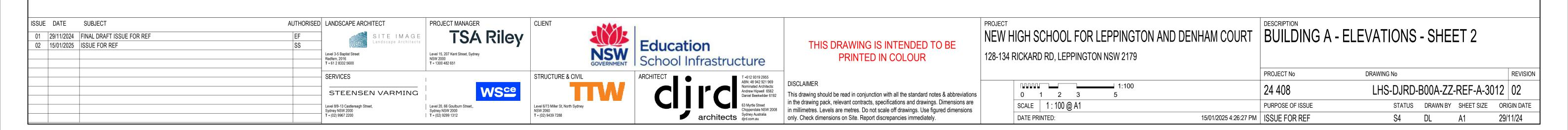


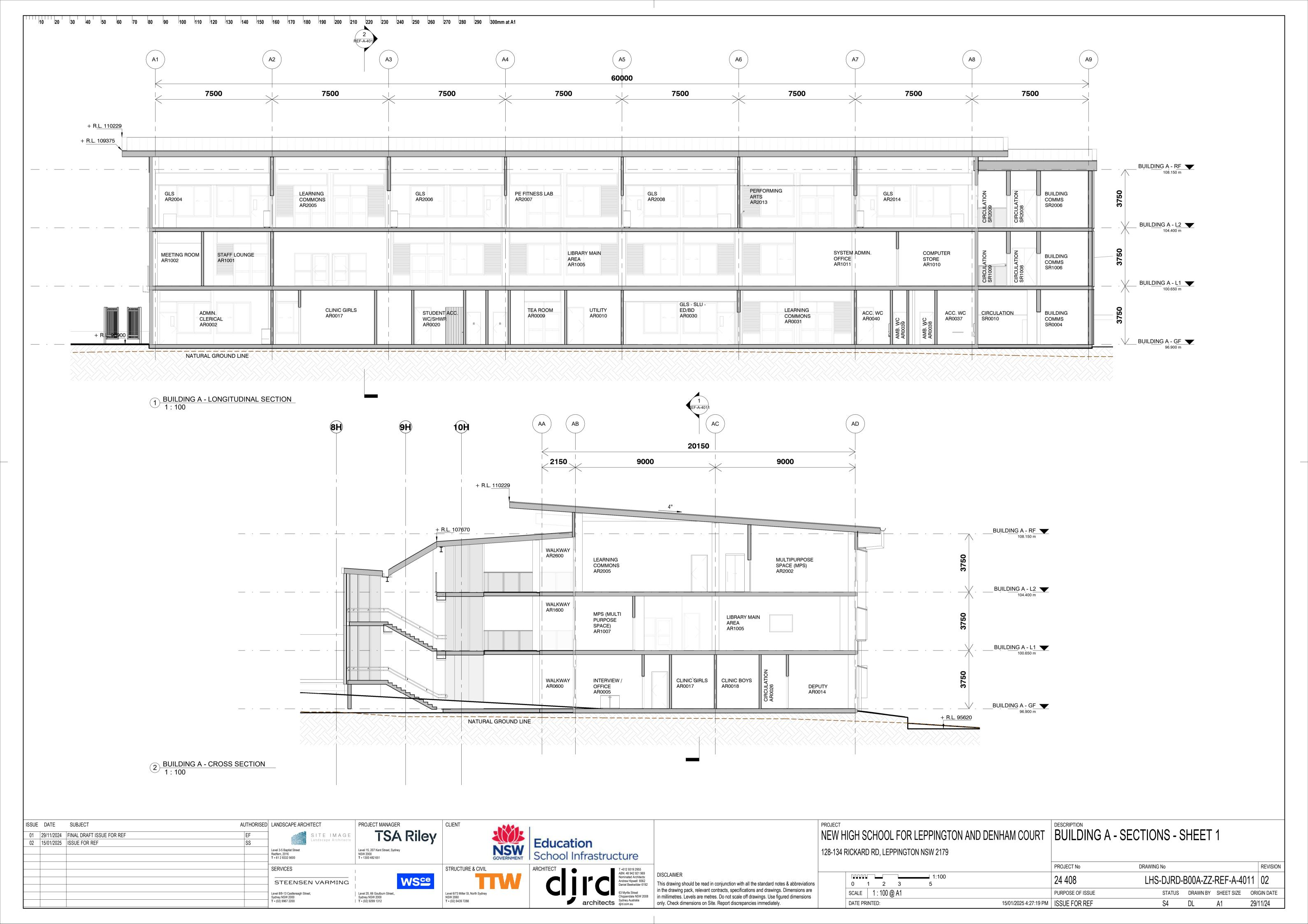


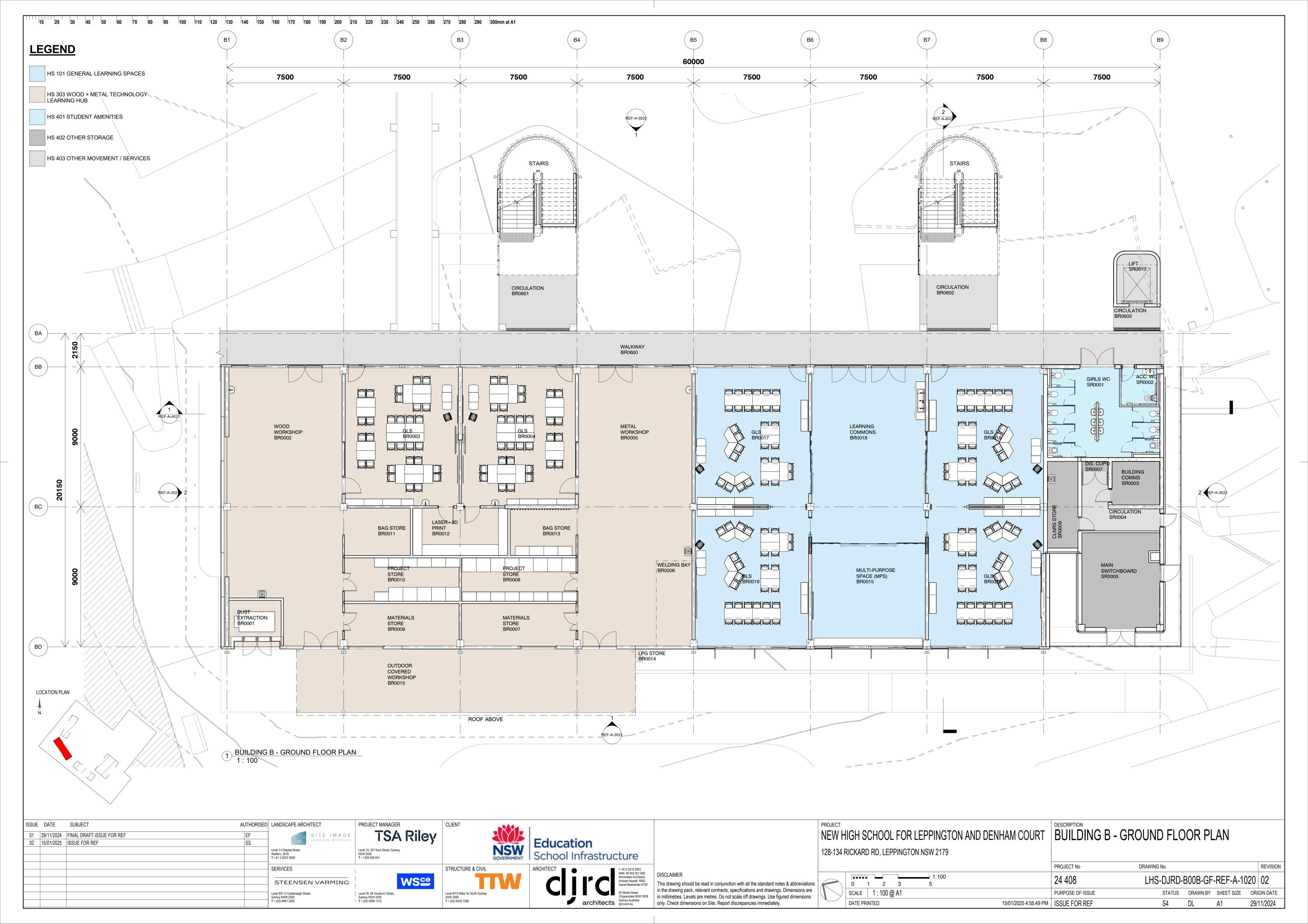
1 BUILDING A - NORTH-WEST ELEVATION 1: 100

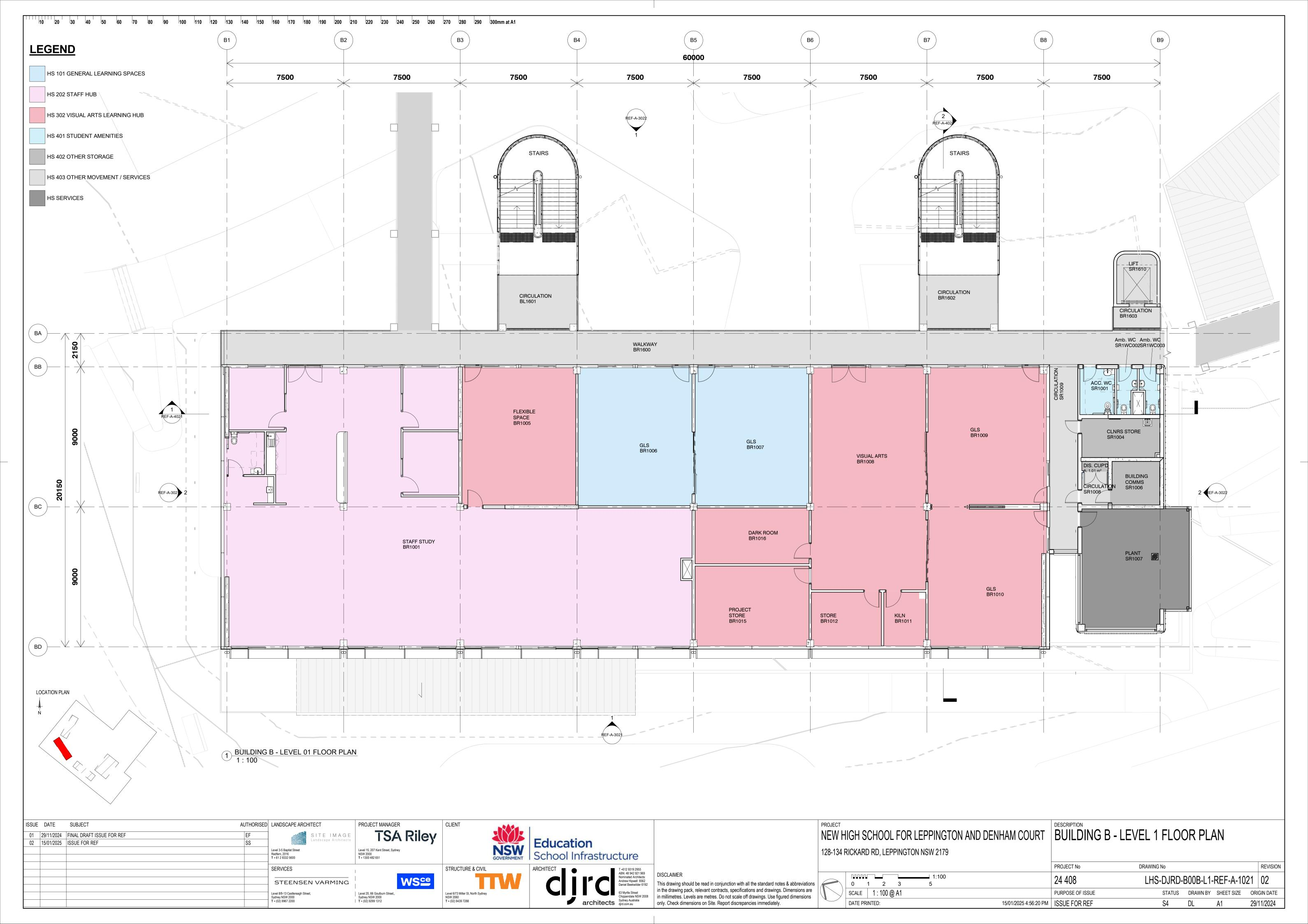


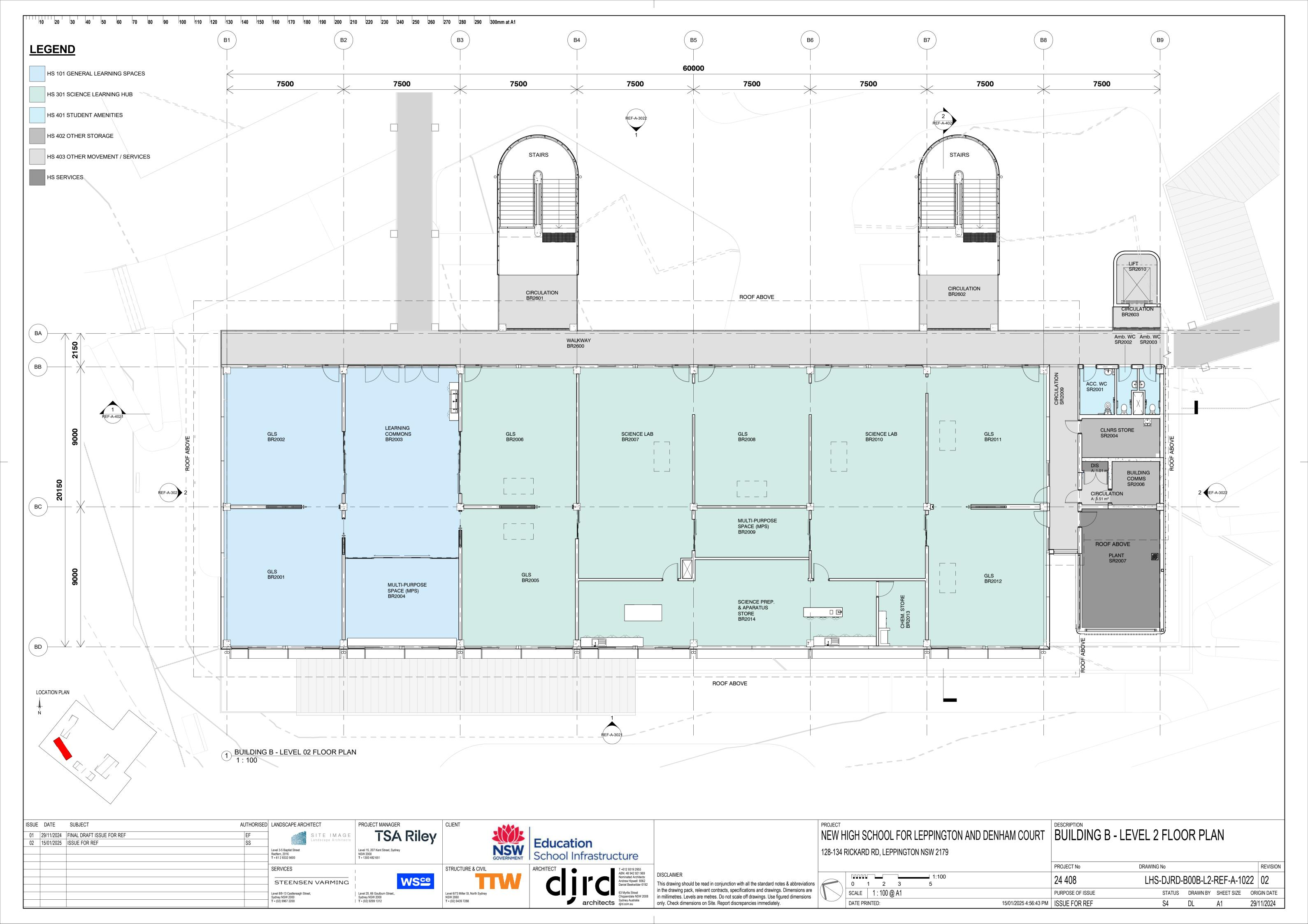
2 BUILDING A - NORTH-EAST ELEVATION 1:100

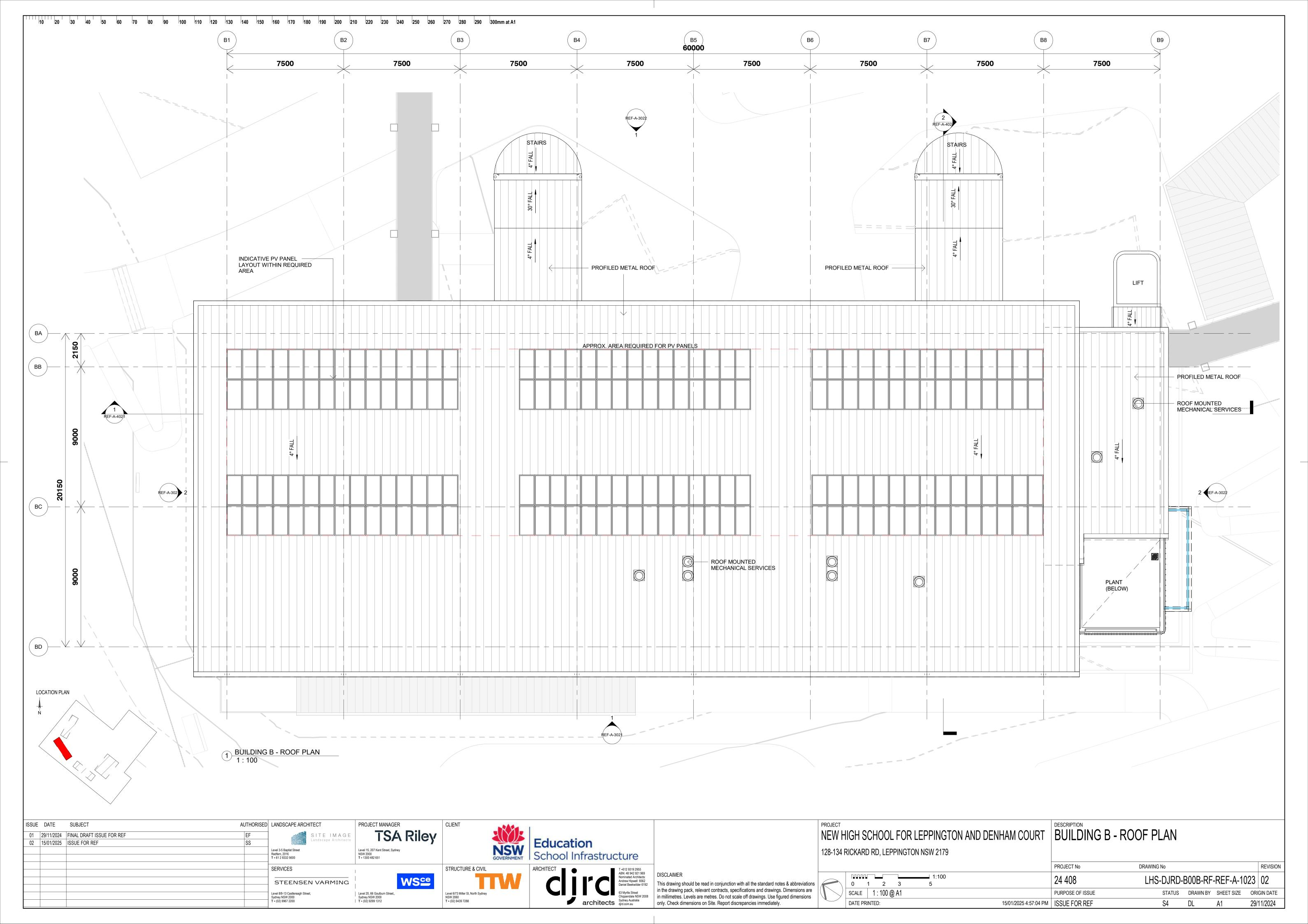





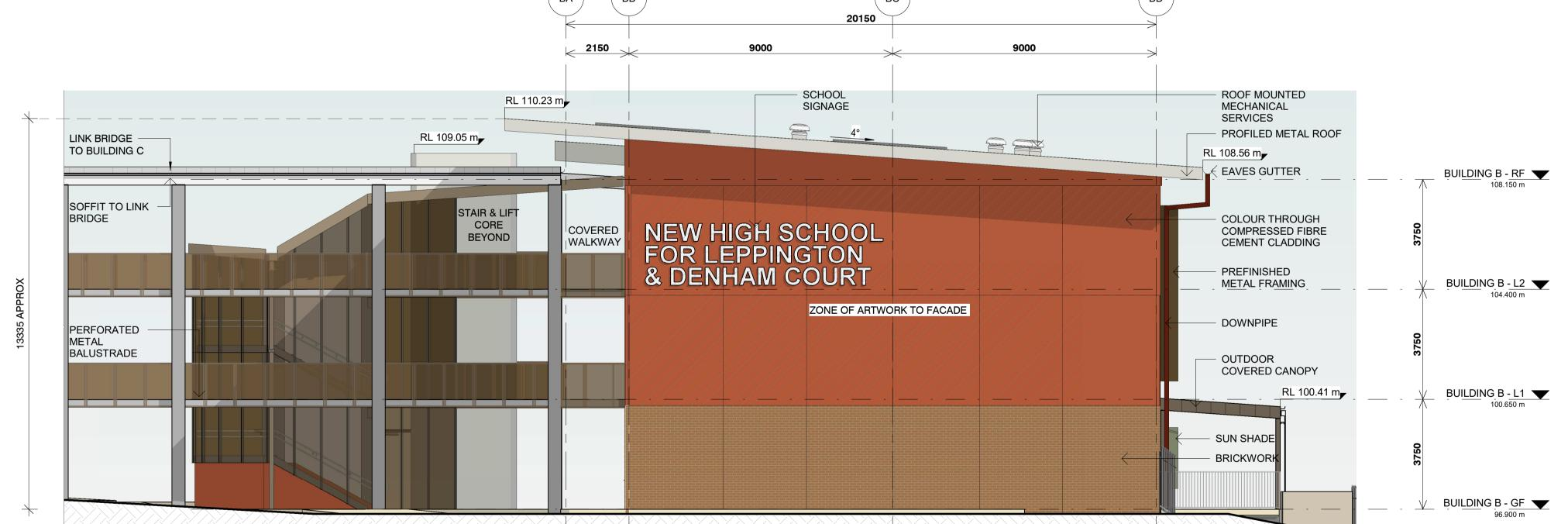












2 BUILDING B - WEST ELEVATION 1:100

